

Minutes

Council Meeting held Thursday 25 July 2019

PUBLIC COPY

NOT CONFIRMED

PLEASE READ THE FOLLOWING IMPORTANT DISCLAIMER BEFORE PROCEEDING

Any plans or documents in agendas and minutes may be subject to copyright. The express permission of the copyright owner must be obtained before copying any copyright material.

Any statement, comment or decision made at a Council meeting regarding any application for an approval, consent or licence, including a resolution of approval, is not effective as an approval of any application and must not be relied upon as such.

Any person or entity who has an application before the Shire of Nannup must obtain, and should only rely on, written notice of the Shire of Nannup's decision and any conditions attaching to the decision, and cannot treat as an approval anything said or done at a Council meeting.

Any advice provided by an employee of the Shire of Nannup on the operation of a written law, or the performance of a function by the Shire of Nannup, is provided in the capacity of an employee, and to the best of that person's knowledge and ability. It does not constitute, and should not be relied upon, as a legal advice or representation by the Shire of Nannup. Any advice on a matter of law, or anything sought to be relied upon as a representation by the Shire of Nannup should be sought in writing and should make clear the purpose of the request. Any plans or documents in Agendas and Minutes may be subject to copyright.

Contents

Item	Minute	Title	Page
1		Declaration of Opening	1
2		Record of Attendance/Apologies/Leave of Absence/Visitors (Previously Approved)	1
3		Response to Previous Public Questions Taken on Notice	1
4		Public Question Time	2
5	19080	Application for Leave of Absence	4
6		Petitions/Deputations/Presentations	4
7		Declarations of Interest	4
8		Confirmation of Minutes of Previous Meetings	4
8.1	19081	Confirmation of Previous Ordinary Council Meeting Minutes	4
9		Minutes Of Council Committees	4
9.1			
10		Announcements by Presiding Member Without Discussion	4
11		Reports by Members Attending Committees	4
12		Reports of Officers	
12.1 12.2	19082 19083	Lewana and Blackwood Complex Fire Recoveries Warren Blackwood Sub-Regional Prospectus and associated Memorandum of Understanding	5 9

12.3	19084	Warren Blackwood Sub-Regional Growth Plan 2019 and associated Memorandum of Understanding	12
12.5	19085	Shire of Nannup - Visitor Centre Service Agreement – Expression of Interest	15
12.6	19086	Monthly Accounts for Payment - June 2019	19
12.7	19087	Budget Monitoring – May 2019	21
13		New Business Of An Urgent Nature Introduced By Decision Of Meeting	13
	19088	Term Deposit Investment	
14		Meeting Closed To The Public	25
	19089 19090	Procedural Motion Procedural Motion	25 25
	19091	Confidential Item - Acting Chief Executive Officer	25
	19092 19093		26 26
15		Elected Members Motions Of Which Previous Notice Has Been Given	27
16		Question By Members Of Which Due Notice Has Been Given	27
17		Closure Of Meeting	27

Minutes

1. DECLARATION OF OPENING/ANNOUNCEMENT OF VISITORS

The Shire President declared the meeting open at 4.33pm.

2. RECORD OF ATTENDANCE/APOLOGIES/LEAVE OF ABSENCE

(previously approved)

ATTENDANCE:

Councillors: T Dean, R Mellema, P Fraser C Buckland, R Longmore, N Steer and C Stevenson.

Tracie Bishop – Acting Chief Executive Officer Jonathan Jones – Manager Infrastructure Jane Buckland – Development Services Officer

APOLOGIES:

Cr V Hansen David Taylor – Chief Executive Officer

LEAVE OF ABSENCE:

Nil

VISITORS:

Jenny Haddon, Cheryle Brown, Gerald Brown, Ian Gibb, Julie Kay, Rita Stallard and Len Gilchrist.

3. RESPONSE TO PREVIOUS PUBLIC QUESTIONS TAKEN ON NOTICE

- **3.1** Mrs Stallard had questions taken on notice at the June Ordinary Council Meeting; a copy of the reply is included as an attachment.
- **3.2** Mr Gilchrist had questions taken on notice at the June Ordinary Council Meeting; a copy of the reply is included as an attachment.

4. PUBLIC QUESTION TIME

Mrs Cheryle Brown

Q 1

As a result of the inclusion of Section 132 in to the CALM Act 2016, relieving Government Departments such as DBCA (Department of Biodiversity, Conservation & Attractions) from liability for damage caused by their plantation harvesting activities (i.e. "No Blame" clause), what actions can the Shire of Nannup & property owners take to ensure DBCA are held accountable for damage caused by plantation waste burn offs?

A 1 Shire President

We will take this question on notice.

Q 2 Mrs Cheryle Brown

In preparation for the severe weather incident on 6th June, the City of Busselton issued a notice on the 3rd June to "prohibit the lighting of any fire in the open air and direct all owners or occupiers of the land to extinguish any fire burning on the land from 1800hrs Tuesday 4th June 2019 to 0800hrs Friday 7th June 2019 inclusive for the whole of the City of Busselton" (which would have included the plantation which started the Jarrahwood fire). Are Government agencies such as DBCA/FPC obliged to comply to these types of notices?

A 2 Shire President

We will take this question on notice.

Q 3 Mrs Cheryle Brown

What actions is the Shire of Nannup taking to legally enforce all plantation harvesting operators (such as DBCA & FPC) and their contractors to be equipped with suitable and effective fire-fighting equipment during and post-harvest activities?

A 3 Shire President

We will take this question on notice.

Q 4 Mrs Cheryle Brown

Are DBCA/FPC required to adhere to Shire of Nannup restricted and/or permit burning periods or do they have an autonomous set of guidelines for enabling them to burn plantation harvest waste during these periods?

A 4 Shire President

We will take this question on notice.

Mrs Rita Stallard - East Nannup Road

Q 1

First of all, Mr President; through you I would like to thank the Mr Jones for his time and patience in explaining the plan and rules for his fire management program at Gussie's Mill and near Jock's Road.

I believe some spot spraying at Gussies Mill is to take place. Could the strip of land between there and Vasse Highway be sprayed also to control the weeds there?

A 1 Infrastructure Manager - Jonathan Jones

We can put that in the program.

Q 2 Mrs Stallard

There is a big sign at the corner of East Nannup Road and Vasse Highway, saying that it is the Warren Blackwood Stock Route. Can you please tell me a bit more about this – whose initiative and why, and where does it run? Does it follow the railway line? Will it travel down East Nannup Road?

A 2 Shire President

We will take this question on notice as I am not completely sure of the exact trail route. I can tell you it was an initiative of the Warren Blackwood Alliance of Councils; started about five years ago. So that is Bridgetown, Manjimup and Nannup. We received some substantial funding to do it. It starts in Bridgetown and goes in two directions. One from Bridgetown to Willow Springs then Nannup and then down to Scott River. The other goes from Bridgetown to Manjimup Equestrian Park; eventually down to Broke Inlet. So they are two designated horse trails. It is a fairly big industry the equestrian industry and we are trying to encourage that type of recreation. I think we received about a half million dollars on camps facilities such as shelters, long drop toilets and horse yards.

Mr Len Gilchrist - Blackwood River Drive

Mr Gilchrist repeated questions he has asked at previous meetings. Mr Gilchrist did not provide his questions in writing as per instructions from Civic Legal. He was advised to contact Civic Legal if he has questions regarding correspondence from them.

5. APPLICATIONS FOR LEAVE OF ABSENCE

19080 STEER/LONGMORE

That Cr Hansen be granted Leave of Absence for the 25 July 2019 Ordinary Shire Meeting.

CARRIED (7/0)

6. PETITIONS/DEPUTATIONS/PRESENTATIONS

Mrs Cheryle Brown spoke to Council regarding the impact of recent fires within the Shire of Nannup. Her presentation has been included as an attachment.

7. DECLARATIONS OF INTEREST

The Shire President will read out any declarations received relating to financial, proximity or impartiality interests and ask for any further declarations to be made.

Ms Tracie Bishop declared a Financial Interest in Item 14.1 Acting Chief Executive Officer.

8. CONFIRMATION OF MINUTES OF PREVIOUS MEETINGS

19081 LONGMORE/BUCKLAND

That the Minutes of the Ordinary Council Meeting held 28 June 2018 be confirmed as a true and correct record.

CARRIED (7/0)

9. MINUTES OF OTHER COUNCIL COMMITTEES/REPRESENTATIVE COMMITTEES

Nil

10. ANNOUNCEMENTS BY PRESIDING MEMBER WITHOUT DISCUSSION

Nil

11. REPORTS BY MEMBERS ATTENDING COMMITTEES

Nil

12. REPORTS OF OFFICERS

AGENDA NUMBER:	12.1
SUBJECT:	Lewana and Blackwood Complex Fire Recoveries
LOCATION/ADDRESS:	Shire of Nannup
NAME OF APPLICANT:	David Taylor – Chief Executive Officer
FILE REFERENCE:	FRC 24 2019
AUTHOR:	Louise Stokes – Recovery Coordinator
REPORTING OFFICER:	David Taylor – Chief Executive Officer
DISCLOSURE OF INTEREST:	Nil
DATE OF REPORT:	15 July 2019
ATTACHMENTS:	12.1.2 - Letter to Haddon's Blackwood Complex Fire 12.1.2 - Letter to Hillbille Wines Lewana Fire

BACKGROUND:

In May 2019 private properties in the Shire of Nannup were impacted by the Lewana Fire, Incident Number: 423437 which was started by harvesting equipment in the Forest Products Commission (FPC) plantation operated by the contractor Total Harvesting Pty Ltd.

At post incident community de-briefs property owners were requested by FPC to submit requests for business compensation claims. Communication has been received from Risk Cover, who are the claims manager for FPC to advise that whilst FPC admits responsibility for starting the fire, they do not admit to liability for private property damage as a consequence of the fire.

Similarly, in the June 2019 Blackwood Complex (Jarrahwood) fire Incident Numbers: 085, 086 and 087 that impacted two private properties in the Shire of Nannup. One property owner, Haddon's has submitted a claim for compensation.

The Department of Biodiversity, Conservation & Attractions (DBCA) initially indicated to property owners that damage would be rectified immediately once quotes were received, this was later revised to enable immediate assistance so to ensure farming practises could continue without further risk. Now Risk Cover has advised that no compensation will be forthcoming.

DBCA has advised that the 'Good Neighbour Policy' has been revoked and the CALM ACT 2016 has been updated to incorporate a 'No Blame' clause.

The link to the Good Neighbour Policy is:

https://www.dpaw.wa.gov.au/images/documents/about/policy/GNP.pdf

The link to the revised CALM ACT (Amendment Bill) is:

http://www.parliament.wa.gov.au/parliament/bills.nsf/BillProgressPopup?openForm&ParentUNID=3923ED5378F6B27C48257E0500447812

COMMENT:

Assistance has been provided to property owners through the recovery process. Red Cross WA has undertaken welfare checks with impacted families.

Current status:

Lewana Fire: FPC has requested from State Government an 'Act of Grace' payment to be shared between impacted property owners. There are 10 private properties who have submitted claims across the Shires of Nannup, Donnybrook Balingup and Bridgetown Greenbushes. FPC has contacted the CEO at the Shire of Nannup to request assistance in the administration of a payment if this request is successful. This is subject to approval and lobbying to Parliamentarians will be required by Council to support this. It is not known if this will be approved.

Blackwood Complex Fire: DBCA has requested that the Haddon's appeal to Risk Cover on the grounds of hardship.

The change in State Government legislation raises the issues of:

- There has been no communication of this change. This legislation was introduced in 2015.
- The 'Good Neighbour Policy' is not listed as one of the revoked policies in the amended CALM act.
- DBCA still enacts some elements of the 'Good Neighbour Policy' during incidents, including:
 - 2.1.2 DEC will involve itself with the local community in preparing and planning for fire incidents. DEC officers will attend shire and brigade meetings and bushfire advisory committee meetings on a regular basis, as far as resources allow, and participate in the Local Emergency Management Committee process.
 - 2.4.4 DEC will pay for the costs that a shire or bushfire brigade incurs on its behalf in hiring contract machinery to suppress a fire on DEC-managed lands (only following authorisation and agreement on contract rates by an appropriate DEC officer), except where mutual aid agreements are in place.
- Private property owners may have considered fencing insurance cover if they had knowledge that the 'Good Neighbour Policy" no longer applied.
- If a fire starts on private property and travels into FPC or DBCA land, the private property owner must compensate costs.
- In the case of the Haddon property impacted in the Blackwood Complex fire, the
 destroyed boundary fencing adds risks that stock could wander onto the Vasse
 highway or Cundinup South road and cause traffic accidents. If this were to occur,
 the private property owner is liable.

STATUTORY ENVIRONMENT:

Conservation and Land Management Amendment Bill 2015 Conservation and Land Management ACT 1984 (State Government Legislation) Department of Environment and Conservation 'Good Neighbour' Policy (State Government Policy).

POLICY IMPLICATIONS:

Nil

FINANCIAL IMPLICATIONS:

Administrative staff resources: Recovery Coordinator resources - casual basis Chief Executive Officer resources – allocation of time.

STRATEGIC IMPLICATIONS:

6.1: Lead, Listen, Advocate, Represent and Provide: 6.2 We are one *To do what is right and fair for the people*

RECOMMENDATIONS:

- 1. That the Shire President and Chief Executive Officer contact Parliamentarians for assistance with these Recoveries and that the State Government provide financial compensation to private property owners for damaged infrastructure and feed as per communication with Risk Cover, and;
- 2. That the Shire President and Chief Executive Officer advocate to Parliamentarians through WALGA Zone for policy change that supports impacted property owners in the instance where State Government incidents impacts private property, and;
- That the Shire Presidents and Chief Executive Officer meets with State Government representatives from Department of Biodiversity, Conservation and Attractions and Forest Products Commission to coordinate a Communications Strategy to inform residents of the already amended existing policy.

19082 MELLEMA/STEVENSON

- 1. That the Shire President and Chief Executive Officer contact Parliamentarians for assistance with these Recoveries and that the State Government provide financial compensation to private property owners for damaged infrastructure and feed as per communication with Risk Cover, and;
- 2. That the Shire President and Chief Executive Officer advocate to Parliamentarians through WALGA Zone for policy change that supports impacted property owners in the instance where State Government incidents impacts private property, and;
- 3. That the Shire Presidents and Chief Executive Officer meets with State Government representatives from Department of Biodiversity, Conservation and Attractions and Forest Products Commission to coordinate a Communications Strategy to inform residents of the already amended existing policy.

AGENDA NUMBER:	12.2		
SUBJECT:	Warren Blackwood Sub-Regional Prospectus and associated Memorandum of Understanding		
LOCATION/ADDRESS:	Shire of Nannup		
NAME OF APPLICANT:	David Taylor – Chief Executive Officer		
FILE REFERENCE:			
AUTHOR:	David Taylor – Chief Executive Officer		
REPORTING OFFICER:	David Taylor – Chief Executive Officer		
DISCLOSURE OF INTEREST:	Nil		
DATE OF REPORT	17 July 2019		
ATTACHMENT:	12.2.1 - Warren Blackwood Sub-Regional Prospectus		
	12.2.2 - Memorandum of Understanding Warren Blackwood Sub-Regional Prospectus		

BACKGROUND:

This document is a collaboration between the Shire of Nannup, Shire of Bridgetown-Greenbushes, Shire of Manjimup, Shire of Donnybrook-Balingup, Shire of Boyup-Brook and the South West Development Commission. This document has been developed to provide an attractive pamphlet showcasing the region. This prospectus was developed initially with particular reference to Talison Lithium as a document that could be included within their future employment packages.

COMMENT:

Warren Blackwood Sub-Regional Prospectus

This document has been in development for the past 6 months and discussed at length in the Warren Blackwood Alliance of Councils (WBAC) meeting, it is merely a method of showcasing the individual communities and what they offer to people looking to move to the region. This document has the potential to be used much further abroad to showcase what is on offer in this region (airport lounges, iconic tourist locations and so on).

Memorandum of Understanding (MOU)

Associated with this document is a MOU with its purpose to clearly identify the roles and responsibilities of each party as they relate to the Warren Blackwood Sub-Regional Prospectus. The key points for Council to consider are as follows;

SHIRE RESPONSIBILITIES UNDER THIS MOU

The Shires shall undertake the following activities:

- Deliver information as applicable to ensure the currency and accuracy of the Warren-Blackwood Sub-Regional Prospectus;
- Share the current, endorsed version of the Warren Blackwood Sub-Regional Prospectus for public access on Shire websites;
- Manage the distribution of hard copies of the Warren Blackwood Sub-Regional Prospectus as deemed appropriate;
- Promote the Warren Blackwood Sub-Regional Prospectus as applicable;
- Review the Warren Blackwood Sub-Regional Prospectus annually to ensure content is current.

SWDC RESPONSIBILITIES UNDER THIS MOU

SWDC shall undertake the following activities:

- Develop the draft document based on information provided by the Shires and including summary contextual detail;
- Provide a draft digital design copy of the inaugural Warren Blackwood Sub-Regional Prospectus;
- Store the current, endorsed version of the Warren Blackwood Sub-Regional Prospectus and apply version changes as identified through the annual review process:
- Promote the Warren Blackwood Sub-Regional Prospectus as appropriate.

EFFECTIVE DATE/DURATION/AMENDMENTS

This agreement is effective as of the date of signature by all authorized representatives indicated below and shall <u>last for five years</u> thereafter. The MOU may be extended or amended to allow for related efforts by mutual agreement of the parties. Any party may withdraw from this agreement upon one hundred eighty (180) days written notice to the other parties.

ST	ΔΤΙ	ITO	RY	FN\	/IR	JNI	/ENT	٠.

Nil

POLICY IMPLICATIONS:

Nil

FINANCIAL IMPLICATIONS:

Printing costs are at the Local Government's responsibilities. It has been suggested to combine printing on the initial run to achieve better economies of scale – this would be as follows;

500 copies – cost to Shire of Nannup is \$320 (quotation) 1,000 copies – cost to Shire of Nannup is \$396 (quotation)

It is proposed that 50% be provided to Talison with the remainder equally distributed to the individual local governments.

Further printing is the responsibility of each individual Shire.

STRATEGIC IMPLICATIONS:

Reference has been made to the Shire of Strategic Community Plan when providing input into the Warren Blackwood Sub-Regional Growth Plan 2019.

This document provides compliments the Shire of Nannup local planning and State planning strategies giving stronger linkage to funding applications.

RECOMMENDATION:

That Council;

- 1. Endorse the Warren-Blackwood Sub-Regional Prospectus, and;
- 2. Endorse the Memorandum of Understanding Warren Blackwood Sub-Regional Prospectus, and;
- 3. Authorise the Chief Executive Officer to sign the Memorandum of Understanding Warren Blackwood Sub-Regional Prospectus on behalf of the Shire of Nannup.

19083 STEER/LONGMORE

That Council;

- 1. Endorse the Warren-Blackwood Sub-Regional Prospectus, and;
- 2. Endorse the Memorandum of Understanding Warren Blackwood Sub-Regional Prospectus, and;
- 3. Authorise the Chief Executive Officer to sign the Memorandum of Understanding Warren Blackwood Sub-Regional Prospectus on behalf of the Shire of Nannup.

AGENDA NUMBER:	12.3	
SUBJECT:	Warren Blackwood Sub-Regional Growth Plan 2019 and associated Memorandum of Understanding	
LOCATION/ADDRESS:	Shire of Nannup	
NAME OF APPLICANT:	David Taylor – Chief Executive Officer	
FILE REFERENCE:		
AUTHOR:	David Taylor – Chief Executive Officer	
REPORTING OFFICER:	David Taylor – Chief Executive Officer	
DISCLOSURE OF INTEREST:	Nil	
DATE OF REPORT:	16 July 2019	
ATTACHMENTS:	12.3.1 - Warren Blackwood Sub-Regional Growth Plan 2019	
	12.3.2 - Memorandum of Understanding Warren Blackwood Sub-Regional Growth Plan	

BACKGROUND:

This document is a collaboration between the Shire of Nannup, Shire of Bridgetown-Greenbushes, Shire of Manjimup, Shire of Donnybrook-Balingup, Shire of Boyup-Brook and the South West Development Commission. This document has been developed to provide a strategic overview of sub-regional economic and social priorities, reflecting localised planning and development documents and aligned with regional and State development documents, including the SW Regional Blueprint. It will be utilized to leverage current and future socio-economic opportunities and pursue funding to facilitate growth.

COMMENT:

Warren Blackwood Sub-Regional Growth Plan 2019

This document has been in development for the past 6 months and discussed at length in the Warren Blackwood Alliance of Councils (WBAC) meeting. A draft of the priorities included within this document was circulated to Councillors for comment earlier this year. This document has now been finalised and ready for Council endorsement.

Memorandum of Understanding (MOU)

Associated with this document is a MOU with its purpose to clearly identify the roles and responsibilities of each party as they relate to the Warren Blackwood Sub-Regional Growth Plan. The key points for Council to consider are as follows;

SHIRE RESPONSIBILITIES UNDER THIS MOU

The Shires shall undertake the following activities:

- Provide information as applicable to ensure the currency and accuracy of the Warren-Blackwood Sub-Regional Growth Plan;
- Share the current, endorsed version of the Warren Blackwood Sub-Regional Growth Plan for public access on Shire websites, and in hard copy as applicable;
- Support the actions and projects identified in the Warren Blackwood Sub-Regional Growth Plan;
- Review the Warren Blackwood Sub-Regional Growth Plan every 12 months, providing feedback on current projects and activities outlined in the document.

SWDC RESPONSIBILITIES UNDER THIS MOU

SWDC shall undertake the following activities:

- Facilitate workshops to identify and discuss sub-regional priorities and projects;
- Develop the inaugural draft document based on information provided by the Shires and including summary strategic contextual detail;
- Provide a digital copy of the inaugural Warren Blackwood Sub-Regional Growth Plan;
- Store the current, endorsed version of the Warren Blackwood Sub-Regional Growth Plan and apply version changes as identified through the yearly review process;
- Promote the Warren Blackwood Sub-Regional Growth Plan as appropriate.

ENDORSEMENT / IMPLEMENTATION

All Shires understand and accept that adoption and implementation of the initial Growth Plan and any future changes to the Growth Plan, as per the review process, will be determined and progressed based on the majority of parties being in agreement with the changes.

STATUTORY ENVIRONMENT:

Nil.

POLICY IMPLICATIONS:

Nil

FINANCIAL IMPLICATIONS:

This document can be utilised to leverage current and future socio-economic opportunities and pursue funding to facilitate growth.

STRATEGIC IMPLICATIONS:

Reference has been made to the Shire of Strategic Community Plan when providing input into the Warren Blackwood Sub-Regional Growth Plan 2019.

This document provides compliments the Shire of Nannup local planning and State planning strategies giving stronger linkage to funding applications.

RECOMMENDATION:

That Council:

- 1. Endorse the Warren Blackwood Sub-Regional Growth Plan 2019, and;
- 2. Endorse the Memorandum of Understanding Warren Blackwood Sub-Regional Growth Plan, and;
- Authorise the Chief Executive Officer to sign the Memorandum of Understanding Warren Blackwood Sub-Regional Growth Plan on behalf of the Shire of Nannup.

19084 BUCKLAND/STEVENSON

That Council;

- 1. Endorse the Warren Blackwood Sub-Regional Growth Plan 2019, and:
- 2. Endorse the Memorandum of Understanding Warren Blackwood Sub-Regional Growth Plan, and;
- 3. Authorise the Chief Executive Officer to sign the Memorandum of Understanding Warren Blackwood Sub-Regional Growth Plan on behalf of the Shire of Nannup.

AGENDA NUMBER:	12.4
SUBJECT:	Shire of Nannup - Visitor Centre Service Agreement – Expression of Interest
LOCATION/ADDRESS:	Shire of Nannup
NAME OF APPLICANT:	Shire of Nannup
FILE REFERENCE:	
AUTHOR:	David Taylor – Chief Executive Officer
REPORTING OFFICER:	David Taylor – Chief Executive Officer
DISCLOSURE OF INTEREST:	Nil
DATE OF REPORT	15 July 2019

BACKGROUND:

The Shire of Nannup has outsourced its Visitor Servicing arrangements to a local business operating in Nannup since 2014. This Agreement expired in June 2019 after Council extension period of 1-year period from 1 July 2018.

Council at its Ordinary Meeting held on the 22nd of February 2018 endorsed the following, with particular attention being made to point 2;

"18036 STEVENSON/LONGMORE

That Council advises the proprietors of "A Taste of Nannup" that it is prepared to consider the following in respect to the provision of Visitor Services beyond June 2018:

- That Council, dependent upon the outcomes of the Local Tourism Organisation development and potential establishment from 1 July 2018, is prepared to consider entering into a further 12-month extension of the Agreement for the provision of Visitor Services with the same conditions and remuneration as previously supplied; and
- 2. That following the above developments in respect to the outcomes of the LTO's potential establishment and its viability in respect to the future delivery of visitor services for the region, and the financial capabilities of the Shire to Nannup to commit to the LTO's ongoing cost structure, Council will then consider whether to re-tender for the provision Visitor Services in Nannup or continue with "A Taste of Nannup" to provide these services for an extended period.

CARRIED (8/0)"

Now that the LTO, known as the Southern Forests Blackwood valley Tourism Association (SFBVTA) has been established and the current Service Agreement has expired, part 2 of the above Resolution is being brought to Council for consideration.

COMMENT:

The Shire of Nannup has committed to a 5-year funding arrangement through the Warren Blackwood Alliance of Councils (WBAC), which is as follows;

2018-19	\$19,250	Completed
2019-20	\$28,325	Budgeted in Current Year
2020-21	\$33,012	-
2021-22	\$24,908	
2022-23	\$16,822	

After consultation with local businesses, other local governments and internal correspondence it is believed by officer's that there is a need for local Visitor Servicing within Nannup and that the SFBVTA is unlikely at this point to replace the need for local visitor servicing. A few reasons being;

- It provides specialised local visitor information particularly for Nannup.
- It adds to the visitor experience with local knowledge and service.
- Offers an opportunity for Nannup visitor services to be tailored over and above what the SFBVTA is performing within the region.

There have been discussions around whether or not technology could replace inperson visitor servicing in Nannup. Even though this is a potential opportunity in the future, it was agreed that currently the most appropriate method suiting currently visitors is still in-person visitor servicing.

The Shire of Nannup Policy ADM4 – Purchasing Policy states the following thresholds;

Amount of Purchase	Model Policy
Up to \$5,000	Direct purchase from suppliers requiring one verbal quotation.
\$5,001 - \$50,000	Obtain at least two verbal or written quotations (unless exempted by proven procurement history).
\$50,001 - \$100,000	Obtain at least three written quotations
\$100,001 - \$149,999	Obtain at least three written quotations containing price and specification of goods and services (with procurement decision based on all value for money considerations).
\$150,000 and above	Conduct a public tender process.

The Shire of Nannup is obligated to operate in alignment with its current Purchasing. It is recommended that the procurement process be conducted as an Expression of Interest (EOI) within a set funding ceiling in alignment with the annual budget.

Interim period for current provider – it has been agreed by the CEO and Shire President to extend the current Visitor Service Agreement for a period of 4 months to allow time for the Shire to complete the procurement process. This is included within the 2019-20 budget allocations.

STATUTORY ENVIRONMENT:

Local Government Act 1995

POLICY IMPLICATIONS:

ADM 4 – Purchasing Policy

FINANCIAL IMPLICATIONS:

19/20 Budget Allocation is \$15,000

It is important to note that this Annual Budget has not yet been formally adopted by Council and is included within this Ordinary Meeting of Council for approval of.

STRATEGIC IMPLICATIONS:

Shire of Nannup Strategic Community Plan 2017–2027 Our Economy

Strategy 2.2 Tourism /Recreation – Support the provision of a Visitor Centre Service and work with Warren Blackwood Alliance of Councils in the establishment of a Local Tourism Organisation or alternative structure in the delivery of Visitor Services.

RECOMMENDATION:

That Council authorise the Chief Executive Officer to;

- 1. Prepare an Expressions of Interest criteria and process in conjunction with the Shire President for the provision of Visitor Centre Servicing within the Shire of Nannup for a 3-year period, and;
- 2. Conduct an advertising period of 2 weeks for the Expressions of Interest in alignment with Council's purchasing policy, and;
- 3. Upon completion of 1 and 2 above, provide to Council a recommended provider to perform the Visitor Centre Servicing in Nannup for a 3-year period.

19085 LONGMORE/MELLEMA

That Council authorise the Chief Executive Officer to;

- 1. Prepare an Expressions of Interest criteria and process in conjunction with the Shire President for the provision of Visitor Centre Servicing within the Shire of Nannup for a 3-year period, and;
- 2. Conduct an advertising period of 2 weeks for the Expressions of Interest in alignment with Council's purchasing policy, and;
- 3. Upon completion of 1 and 2 above, provide to Council a recommended provider to perform the Visitor Centre Servicing in Nannup for a 3-year period.

-
12.5
Monthly Accounts for Payment - June 2019
Nannup Shire
N/A
FNC 8
Robin Lorkiewicz –Corporate Services Officer
Tracie Bishop – Manager Corporate Services
None
None
12 July 2019
12.5.1: Accounts for Payment – June 2019

BACKGROUND:

The Accounts for Payment for the Nannup Shire Municipal Account fund and Trust Account fund from 1 June 2019 to 30 June 2019 as detailed hereunder and noted on the attached schedule, are submitted to Council.

COMMENT:

If Councillors have questions about individual payments prior notice of these questions will enable officers to provide properly researched responses at the Council meeting.

There is currently one corporate credit card in use. A breakdown of this expenditure in the monthly financial report is required to comply with financial regulations. This breakdown is included within the attachments.

Municipal Account		
Accounts paid by EFT	11658 – 11765	332,750.90
Accounts paid by cheque	20382 – 20395	5,606.80
Accounts paid by Direct Debit	DD10486.1 – DD10512.11	58,257.65
Sub Total Municipal Account		\$396,615.35
Trust Account		
Accounts paid by EFT	11747 – 11749, 11759	11,477.00
Accounts Paid by cheque		0.00
Sub Total Trust Account		\$11,477.00
Total Payments		\$408,092.35

STATUTORY ENVIRONMENT:

LG (Financial Management) Regulation 13

POLICY IMPLICATIONS:

None.

FINANCIAL IMPLICATIONS:

As indicated in Schedule of Accounts for Payment.

STRATEGIC IMPLICATIONS:

None.

RECOMMENDATION:

That the List of Accounts for Payment for the Nannup Shire Municipal Account fund totalling \$408,092.35 1 June 2019 to 30 June 2019 in the attached schedule(s) be endorsed.

19086 STEVENSON/MELLEMA

That the List of Accounts for Payment for the Nannup Shire Municipal Account fund totalling \$408,092.35 1 June 2019 to 30 June 2019 in the attached schedule(s) be endorsed.

AGENDA NUMBER:	12.6.
SUBJECT:	Budget Monitoring – May 2019
LOCATION/ADDRESS:	Nannup Shire
NAME OF APPLICANT:	N/A
FILE REFERENCE:	FNC 15
AUTHOR:	Robin Lorkiewicz – Corporate Services Officer
REPORTING OFFICER:	Tracie Bishop – Manager Corporate Services
DISCLOSURE OF INTEREST:	None
DATE OF REPORT	12 July 2019
ATTACHMENT:	12.6.1 - Financial Statements for the period ending 31 May 2019

BACKGROUND:

Local Government (Financial Management) Regulation 34(1) requires that Council report monthly on the financial activity from all the various operating and capital divisions. Council has adopted a variance threshold of 10% or \$30,000, whichever is the greater on which to report. The statutory statements are appended at Attachment 12.6.1.

Whilst this has resulted in all variances of 10% being identified and reported, it only focuses attention on the performance to the month in question and not the likely outturn at the end of the year.

Monthly reporting draws on the flexibility allowed in the Financial Management Regulations to draw attention to likely under and overspends at the end of the year.

COMMENT:

Please refer to the attachment, Financial Statements for period ending 31 May 2019 for a detailed analysis of our end of year position, Note 2.

STATUTORY ENVIRONMENT:

Local Government (Financial Management) Regulation 34(1)(a).

POLICY IMPLICATIONS:

Nil.

FINANCIAL IMPLICATIONS:

The attached financial statements detail financial outcomes for 2018/19.

STRATEGIC IMPLICATIONS:

Nil.

RECOMMENDATION:

Monthly Financial Statements for the period ending 31 May 2019 be received.

19087 STEVENSON/MELLEMA

Monthly Financial Statements for the period ending 31 May 2019 be received.

13. NEW BUSINESS OF AN URGENT NATURE INTRODUCED BY DECISION OF MEETING

13.1 OFFICERS

19088 STEVENSON/LONGMORE

That Council allow the following motion to be considered as an Urgent Motion.

CARRIED (7/0)

AGENDA NUMBER:	13.1
SUBJECT:	Term Deposit Investment
LOCATION/ADDRESS:	
NAME OF APPLICANT:	Tracie Bishop
FILE REFERENCE:	FNC 1
AUTHOR:	Tracie Bishop – Acting Chief Executive Officer
REPORTING OFFICER:	Tracie Bishop – Acting Chief Executive Officer
DISCLOSURE OF INTEREST:	Nil
DATE OF REPORT:	25 July 2019
ATTACHMENTS:	Nil

BACKGROUND:

Council's Investment Policy FNC 7 states:

Where investments of greater duration than 12 months are desired, Council officers are to obtain independent financial advice from a Certified Financial Planner with regard to specific investment selection.

The maximum amount that may be invested with any one institution is \$4 million for deposits requiring less than 24 hours notice of withdrawal and \$2 million for all other deposits.

The Chief Executive Officer can authorise a transaction which exceeds the maximum investment limit with any one institution and must record the reason for any departure from the policy and report this to Council. In such cases the appropriate authorising signature should be recorded in a central register.

COMMENT:

Officers recently looked at investment prospects for Council funds. The analysis process completed in this regard is to firstly look at the requirements of the cash flow for the upcoming periods and then to look at the investment rates available.

While looking at rates, officers sought rates from Commonwealth Bank of Australia, Westpac Banking Corporation, Bankwest and Bendigo Bank. After this process was completed the bank with the higher rate was chosen. In this instance Westpac Banking Corp offered a rate that none of the other competitors were prepared to match. On this basis, two term deposits were opened. One for \$500k (Municipal) and the second for \$2.55M (Reserve).

As per Council's Investment Policy the requirement, based on these deposits, is that Council endorse these actions.

	STATUTORY ENVIRONMENT:		
	Nil.		
	POLICY IMPLICATIONS:		
	Nil.		
	FINANCIAL IMPLICATIONS:		
	Increased income as a result of interest received.		
STRATEGIC IMPLICATIONS:			
	Nil.		
	RECOMMENDATION:		
	That Council endorse the actions of the Acting Chief Executive Officer whereby the maximum investment limit identified within Council's Policy FNC7 has been exceeded. Reason for exceeding this limit is on the basis that the interest rate available at this institution exceeded that of all other competitors.		

19089 STEVENSON/MELLEMA

That Council endorse the actions of the Acting Chief Executive Officer whereby the maximum investment limit identified within Council's Policy FNC7 has been exceeded. Reason for exceeding this limit is on the basis that the interest rate available at this institution exceeded that of all other competitors.

13.2 ELECTED MEMBERS

Nil.

14. MEETING CLOSED TO THE PUBLIC

(Confidential Items)

14.1 MATTERS FOR WHICH THE MEETING MAY BE CLOSED

PROCEDURAL RECOMMENDATION:

That the meeting be closed to members of the public in accordance with Sections 5.23(2) (a), (b) and (c) of the Local Government Act 1995.

(The following report is confidential in accordance with Section 5.23(2)(a),(b) and (c) and of the Local Government Act 1995, being a matter effecting an employee, the personal affairs of a person and a contract that may be entered into by the Local Government)

19090 STEER/STEVENSON

That the meeting be closed to members of the public in accordance with Sections 5.23(2) (a), (b) and (c) of the Local Government Act 1995.

(The following report is confidential in accordance with Section 5.23(2)(a),(b) and (c) and of the Local Government Act 1995, being a matter effecting an employee, the personal affairs of a person and a contract that may be entered into by the Local Government)

AGENDA NUMBER:	14.1
SUBJECT:	Confidential Item - Acting Chief Executive Officer
LOCATION/ADDRESS:	Shire of Nannup
NAME OF APPLICANT:	David Taylor
FILE REFERENCE:	PSN
AUTHOR:	David Taylor – Chief Executive Officer
REPORTING OFFICER:	David Taylor – Chief Executive Officer
DISCLOSURE OF INTEREST:	Financial Interest - David Taylor - Chief Executive Officer
DATE OF REPORT	25 July 2019

The Manager Corporate Services declares a Financial Interest as this item relates to employment contract. The Manager Corporate Services left the meeting 5.15pm

19091 MELLEMA/STEVENSON

That standing orders be suspended.

CARRIED (7/0)

19093 MELLEMA/STEVENSON

That the meeting be opened to the members of the public in accordance with Sections 5.23(1) (a) and (b) of the Local Government Act 1995.

CARRIED (7/0)

The Manager Corporate Services returned to the meeting 5.30pm.

14.2 PUBLIC READING OF RESOLUTIONS THAT MAY BE MADE PUBLIC

19092 STEER/MELLEMA

That Council approves:

- 1. The Chief Executive Officer's leave, being a combination of Paternity and Annual, for the period from 22 July 2019 up to the 13 August 2019 inclusive and appoints Ms Tracie Bishop as Acting Chief Executive Officer during this period or until the Chief Executive Officer returns to work.
- 2. Authorise the Shire President to vary the dates within 1 above if necessary, with the agreement of the Chief Executive Officer.
- 3. Approves the Chief Executive Officer to work from home on an ad-hoc basis during the period specified in Part 1 above and that the time worked be offset against Annual Leave to be taken. A diary is to be kept and approved by the Shire President before processing.

15. ELECTED MEMBERS MOTIONS OF WHICH PREVIOUS NOTICE HAS BEEN GIVEN

Nil.

16. QUESTIONS BY MEMBERS OF WHICH DUE NOTICE HAS BEEN GIVEN

Nil.

17. CLOSURE OF MEETING

The Shire President declared the meeting closed at 5.33 pm.

MINUTES

Risk Management Advisory Committee

Minutes for a meeting of the Shire of Nannup Risk Management Advisory Committee Meeting To be held at 2.30pm, Tuesday 26 March 2019 in Council Chambers

CONFIRMATION OF MINUTES
These minutes comprising pages 1 – 8 were confirmed by Committee on 13/9/11. as a true and accurate record.
Cr R Longmore

1. DECLARATION OF OPENING/ANNOUNCEMENT OF VISITORS

Chair Cr Bob Longmore, Council Representative, declared the meeting open at 2.32pm

Visitors: Nil

2. RECORD OF ATTENDANCE/APOLOGIES/LEAVE OF ABSENCE (previously approved)

Tracie Bishop – Manager Corporate Services Robin Lorkiewicz – Office Representative John Brough – Depot Supervisor Cr Bob Longmore – Council Representative Lincoln Kay – Depot Representative Neroli Logan – Regional Risk Coordinator

Apologies

Jonathon Jones – Manager Infrastructure Cr Norm Steer – Council Representative

- 3. RESPONSE TO PREVIOUS PUBLIC QUESTIONS TAKEN ON NOTICE Nil
- 4. PUBLIC QUESTION TIME
- 5. PETITIONS/DEPUTATIONS/PRESENTATIONS
 Nil
- 6. CONFIRMATION OF MINUTES OF PREVIOUS MEETINGS

BISHOP/LONGMORE

The Minutes of the Risk Management Advisory Committee held on the 23 October 2018 be confirmed as a true and correct record.

CARRIED 6/0

7. BUSINESS ARISING FROM PREVIOUS MINUTES

Nii

8. ANNOUNCEMENTS BY PRESIDING MEMBER WITHOUT DISCUSSION

Nil

9. REPORTS BY MEMBERS ATTENDING COMMITTEES Nil

10.REPORTS OF OFFICERS

MINUTES NUMBER:

10.1.

SUBJECT:

Receipt of all Site Checklists and Incident/Hazard

Forms

LOCATION/ADDRESS:

Nannup

NAME OF APPLICANT:

Shire of Nannup

FILE REFERENCE:

ADM 26

AUTHOR:

Tracie Bishop - Manager Corporate Services

REPORTING OFFICER-

Tracie Bishop - Manager Corporate Services

DISCLOSURE OF INTEREST:

None

DATE OF REPORT:

26 March 2019

ATTACHMENTS:

10.1.1 Site Checklists

10.1.2 Incident/Hazard Forms

BACKGROUND:

Hazard Identification Checklists, Site Checklists and Incident Reports are presented at each meeting as a way of identifying either areas of concern or areas that need work applied to.

COMMENT:

2 Incidents reported by Depot Safety Representative; 26 February 2019 a near miss with a chainsaw incident report filed and on 1 March 2019 a sprained back caused by a blower that is mounted to the operators back. Remedy to change approach to the starting procedure by using a second person.

STATUTORY ENVIRONMENT: Nil

POLICY IMPLICATIONS: Nil

FINANCIAL IMPLICATIONS: Nil

STRATEGIC IMPLICATIONS: Nil

VOTING REQUIREMENTS: Simple Majority

RECOMMENDATION:

LORKIEWICZ/BISHOP

That the Checklists and Incident reports presented to the meeting be accepted.

CARRIED 6/0

MINUTES NUMBER:

10.2.

SUBJECT:

Business from Previous Meeting

LOCATION/ADDRESS:

Nannup

NAME OF APPLICANT:

Shire of Nannup

FILE REFERENCE:

ADM 26

AUTHOR:

Tracie Bishop - Manager Corporate Services

REPORTING OFFICER:

Tracie Bishop - Manager Corporate Services

DISCLOSURE OF INTEREST:

None

DATE OF REPORT:

26 March 2019

ATTACHMENTS:

COMMENT:

Nil.

STATUTORY ENVIRONMENT: Nil

POLICY IMPLICATIONS: Nil

FINANCIAL IMPLICATIONS: Nil

STRATEGIC IMPLICATIONS: Nil

VOTING REQUIREMENTS: Simple Majority

RECOMMENDATION:

That items will be progressed to any further meetings until such time as they have been completed. No items identified for this period.

MINUTES NUMBER:

10.3.

SUBJECT:

Review of Strategic Risks

LOCATION/ADDRESS:

Nannup

NAME OF APPLICANT:

Shire of Nannup

FILE REFERENCE:

ADM 22

AUTHOR:

Tracie Bishop - Manager Corporate Services

REPORTING OFFICER:

Tracie Bishop - Manager Corporate Services

DISCLOSURE OF INTEREST:

None

DATE OF REPORT:

26 March 2019

ATTACHMENTS:

10.3.1 Strategic Risk Register

10.3.2 Potential Consequences/Impacts – Laminated Copy provided to all Risk Management members.

BACKGROUND:

The Risk Management Policy (RM1) requires that the Shire of Nannup will manage risks continuously using a process involving the identification, analysis, evaluation, treatment, monitoring and review of risks. In order to do this each risk must be identified, catalogued on the Risk Register, scored and monitored.

The Risk Management Policy states that:

"The Risk Management Advisory Committee will ensure that all risk management processes are fully recorded throughout the Shire and documented through the Shire's records management system. This will include regular monitoring to ensure closeout of risks and identification of ongoing issues and trends."

COMMENT:

A new strategic risk be introduced; Vexacious Customers. Neroli and Tracie to work together to draft the strategic risk template and put forward to members of the committee for review.

This meeting:		
Community Expectations:	Current:	Likelihood 2, Impact 2
Reliance on External Funding:	Current:	Likelihood 4, Impact 3
_	Target:	Likelihood 4, Impact 2
State Government Devolvment of	Responsibilit	es:
	Current:	Likelihood 3, Impact 3
DBCA Land Management:	Current:	Likelihood 5, Impact 4
220:12:::::::::::::::::::::::::::::::::	Target:	Likelihood 5, Impact 2
Structural Reform of the Shire:	Current:	Likelihood 2, Impact 4
	Target:	Likelihood 3, Impact 3
	· ·	-
Sustainability of the Shire:	Current:	Likelihood 2, Impact 4
oustainability of the string.	Target:	Likelihood 2, Impact 3
Workforce Capacity & Capability:		Likelihood 3, Impact 2
Worklorde dapasity a dapasity.		
Economic Development:	Current:	Likelihood 3, Impact 3
Ecoloniae parciopinana	Target:	Likelihood 2, Impact 3
Ineffective Governance:	Current:	Likelihood 2, Impact 3
	Current:	Likelihood 3, Impact 3
Natural Disaster:	Target:	Likelihood 2, Impact 3
	ı aiyet.	Lincilliood 2, impact o

STATUTORY ENVIRONMENT: Nil.

Cyber Security:

POLICY IMPLICATIONS: The Strategic Risk Register forms part of the Integrated Reporting Framework.

Current:

Target:

FINANCIAL IMPLICATIONS: Nil

STRATEGIC IMPLICATIONS: The Strategic Risk Register summarises the key risks facing the council.

VOTING REQUIREMENTS: Simple Majority.

RECOMMENDATION:

That the Risk Management Advisory Committee review the Strategic Risk Reporting sheets at Attachment 1 and agree Risk Target Scores for each risk above the Risk Tolerance Line and the measures need to mitigate those risks. These reviews should be completed bi-annually from this point forward

KAY/BISHOP

Likelihood 2, Impact 3

Likelihood 2. Impact 2

That the Risk Management Advisory Committee review the Strategic Risk Reporting sheets at Attachment 1 and agree Risk Target Scores for each risk above the Risk Tolerance Line and the measures need to mitigate those risks. These reviews should be completed bi-annually from this point forward.

AGENDA NUMBER:

10.4.

SUBJECT:

Review of Continuity Plan

LOCATION/ADDRESS:

Nannup

NAME OF APPLICANT:

Shire of Nannup

FILE REFERENCE:

ADM 22

AUTHOR:

Tracie Bishop - Manager Corporate Services

REPORTING OFFICER:

Tracie Bishop - Manager Corporate Services

DISCLOSURE OF INTEREST:

None

DATE OF REPORT:

26 March 2019

ATTACHMENTS:

10.4.1 Business Continuity Plan.

COMMENT: Nil.

STATUTORY ENVIRONMENT: Nil

POLICY IMPLICATIONS: Nil

FINANCIAL IMPLICATIONS: Nil

STRATEGIC IMPLICATIONS: Nil

VOTING REQUIREMENTS: Simple Majority

RECOMMENDATION:

The Business Continuity Plan be discussed each meeting until such time the document can be formally endorsed by Council.

11. NEW BUSINESS OF AN URGENT NATURE INTRODUCED BY DECISION OF MEETING

- (a) OFFICERS
- (b) ELECTED MEMBERS

12. GENERAL BUSINESS

- 12.1 Safety Assessment Report November 2018 Neroli of LGIS spoke to the report. Reviewed the document.
- 12.2 Tier 2 OSH Assessment Plan Action Plan Neroli has highlighted a few key areas, see attached. Neroli will work closely with Shire of Nannup to address any audit findings.
- 12.3 LGIS Award Presentation 9 April 2019

 Award presentation to be held at 2.30 on 9 April, Tracie to inform councillors of this at the Ordinary Meeting of Council on 28 March 2019.
- 12.4 OSH Management Systems
- 12.4.1 Items for review included in next Outdoor Staff Toolbox meeting

- 12.4.1.1 7.2 Chainsaw Safety & Tree Pruning
- 12.4.1.2 7.3 Chemicals and Hazardous Substances
- 12.4.1.3 7.4 Confined Spaces
- 12.4.1.4 7.6 Danger Tags
- 12.4.1.5 7.7 Electrical Equipment
- 12.4.1.6 7.11 Outdoor Clothing Policy
- 12.4.1.7 7.12 Personal Protective Equipment 12.4.1.8 7.17 Tree Callouts
- 2.2 Safety & Risk Management Plan Recommended to Table 12.4.2 until thorough review undertaken
- 3.2 OSH Responsibilities Procedure 12.4.3 Tabled due to OSH Act being reviewed and updated, any mention of this OSH Act would require us to review any policy that mentions it again. Neroli suggest we review these once this Act is reviewed and made new legislation.
- 5.1 OSH Issue Resolution Procedure 12.4.4 Tabled due to OSH Act being reviewed and updated, any mention of this OSH Act would require us to review any policy that mentions it again. Neroli suggest we review these once this Act is reviewed and made new legislation.
- 5.2 Shire of Nannup Risk Management Committee Structure 12.4.5 Minor Changes - Lincoln Kay Added in place of Michael Merritt and Councillor Committee Members Expiration of Duties updated to October 2019.
- 5.3 Consultation and Communication Procedure 12 4.6 Tabled due to OSH Act being reviewed and updated, any mention of this OSH Act would require us to review any policy that mentions it again. Neroli suggest we review these once this Act is reviewed and made new legislation.
- 5.3.1 OSH Reporting Requirements Procedure 12.4.7 Tabled due to OSH Act being reviewed and updated, any mention of this OSH Act would require us to review any policy that mentions it again. Neroli suggest we review these once this Act is reviewed and made new legislation.
- 8.3 Critical Incident Management Procedure 12.4.8 Tabled due to OSH Act being reviewed and updated, any mention of this OSH Act would require us to review any policy that mentions it again. Neroli suggest we review these once this Act is reviewed and made new legislation.
- 8.4.1 Evacuation Diagram Town Hall 1 12.4.9 No Change.
- 8.4.2 Evacuation Diagram Town Hall 2 12.4.10 No Change.

- 12.4.11 8.4.3 Evacuation Diagram Town Hall 3 No Change.
- 12.4.12 8.4.4 Evacuation Diagram Old Roads Board 1 No Change.
- 12.4.13 8.4.5 Evacuation Diagram Old Roads Board 2 No Change.
- 12.4.14 8.4.6 Evacuation Diagram Community Kindergarten No Change.
- 12.4.15 8.4.7 Evacuation Diagram Depot & Workshop & Depot Draft Presented

Minor Changes expected, Neroli to draft new version and present at next meeting for review.

12.4.16 8.4.11 Evacuation Diagram Shire Offices No Change.

12.4.17 Proposed New Policy – Working Alone

Lincoln raised issue around isolated workers, such as Grader Operators, Rangers, and Firebreak Inspectors. The new policy should address issues such as How to deal with emergencies with lone workers, provide allowance for a device to monitor health and safety whilst working alone. It was discussed that potentially 3 devices would need to be purchased and policy to prescribe the device. Lincoln and Neroli to gather other small regional local government policies for reference.

13. ELECTED MEMBERS MOTIONS OF WHICH PREVIOUS NOTICE HAS BEEN GIVEN

Nil

14. QUESTIONS BY MEMBERS OF WHICH DUE NOTICE HAS BEEN GIVEN

Nil

15. NEXT MEETING

TBA

16.CLOSURE OF MEETING

Cr Longmore declared the meeting closed at 3.53pm

Community Expectations - Inability to meet community expectations of Shire's services, levels of engagement and/or public infrastructure.

Chief Executive Officer Risk:

Risk Owner:

ಬ	4	3	7	-		E
					~	mpaci
			ပ		2	
					3	
					4	
					S	

Triggers. What could cause this risk to materialise?	 could mining industry changes, red tape, funding constraints, lack of expertise, structural reform, unrealistic expectations, lack of communication, reactive/squeaky wheel engagement, lack of IT and infrastructure security
Consequence/Impact:	Increased level of complaints. Lack of stakeholder and community trust and respect
	Disharmony Reduction in community involvement

C = Current Risk Score T = Target Risk Score (if Current score above tolerance line)

	Action by:
s, newsletter	Responsibility for Action: CEO CEO CDO MCS CEO
Mitigating Actions/Controls Aiready in Flace: Community information, surveys, media releases, newspaper advertisements, mail drops, reference groups, newsletter Council Action Plan, Reporting on Community Strategic Plan Operational inspections and procedures, Rates book Community aspirations and wish list.	Eurther Mitigating Actions Required to Reach Target Risk Score: Further Mitigating Actions Required to Reach Target Risk Score: Set clearer standards and expectations for service levels Inform community of what we don't do Investigate alternative information channels (social media) Cost and inform community of implications of meeting expectations Analyse community feedback for trends

TERMINATE:

TRANSFER:

TREAT:

TOLERATE:

Reliance on External Funding - Inability to deliver expected services due to variation, change or withdrawal of Risk:

Federal/State Government funding.

Manager Corporate Services Risk Owner:

		p	00	yil:	ike	٦
S	4	က	7	1		IIII
					-	Impact
	-				N	_
	U				က	
					4	
					r)	

External funding declines through contraction of State budget, changing priorities, economic reasons, political Minutess. Inability to deliver on grants. Perceptions of need from outside stakeholders. Global financial issues/constraints	Consequence/Impact: Cost reduction measures need to be implemented. Inability to deliver services Unsustainable Local Government
Triggers. What could cause this risk to materialise?	Consequence/Impact:

C = Current Risk Score

T = Target Risk Score (if Current score above tolerance line)

Lobbying Identification of available grants Acquitting grants on time Acquitting grants on time Long Term Financial Planning Eurther Mitigating Actions Required to Reach Target Risk Score: Develop shared services and assets Identify alternative income sources Identify alternative income sources Promote financial performance	Mitigating Actions/Controls Already in Place:		
Target Risk Score:	Lobbying Identification of available grants Acquitting grants on time		
rarger hisk ocore:	Further Mitigation Actions Beautiful to Booch Townst Dist. 6		
	Control of the section of the sectio	Responsibility for Action:	Action by
	Develop shared services and assets Identify alternative income sources	- LWS	_
	Promote financial performance	MCS	-

TERMINATE: TRANSFER: TREAT: **TOLERATE:**

SMT MCS MCS

State Government Devolvement of Responsibilities - Inability to fund and fulfil additional requirements from State Government devolvement of responsibility. Risk:

Risk Owner:

2	4	က	2	-		
					-	10000
					7	
		O			က	
					4	
					S	

C = Current Risk Score T = Target Risk Score (if Current score above tolerance line)

Mitigating Actions/Controls Already in Place: Involvement in pilot projects Lobbying at Local Government level and at WALGA level

Action by: Responsibility for Action: Further Mitigating Actions Required to Reach Target Risk Score:

TOLERATE:

TREAT:

TRANSFER:

TERMINATE:

Risk:

DBCA Land Management - Inability to influence Department of Biodiversity Conservation & Attractions activities, management and usage of their land that is 85% of the Shire

Chief Executive Officer Risk Owner:

ro.	4	က	2	-	-	Impact
F					2	,
					က	
ပ					4	
		L			വ	

Triggers. What could cause this risk to	could Inability to adhere to good neighbour policy, Differing expectations between State and Local k to Governments, Failure to manage fuel loads
materialise?	Decreasing front line personnel/operational staff
Consequence/Impact:	Poor neighbours to private landowners
	Fuel loads & consequent fire risk
	Increased reliance on community volunteers
	Increase of weeds and pests and associated management costs
	Barrier to development and revenue generation

C = Current Risk Score T = Target Risk Score (if Current score above tolerance line)

	Responsibility for Action: CEO CEO Shire President CEO Shire President CEO/MI
Mitigating Actions/Controls Aiready in Place: Lobbying Meetings with local management LEMC representation	Further Mitigating Actions Required to Reach Target Risk Score: Investigate Biosecurity Act 2007 options Increase political lobbying with local politicians Work with WBAC & WALGA to promote action at State Government level Meet with local DBCA managers Lead by example – improve our own management of weeds Implement Spray Program – manage quantities & types of chemicals Number of personnel in DBCA in Nannup –Lobby for more

TOLERATE:

TREAT:

TRANSFER:

TERMINATE:

Structural Reform of the Shire - Unknowns and uncertainties associated with Local Government structural reform resulting in impacts to the Shire's current and future identity. Risk:

Chief Executive Officer Risk Owner:

		p	00	4! I	ķв	П
2	4	က	2	-		E
					-	mpact
					2	4
		H			က	
			ပ		4	
					ß	

could The state government could reorganise this tier of government to force local governments to amalgamate.	Consequence/Impact: Shire ceases to be an independent entity.	
Triggers. What could cause this risk to materialise?	Consequence/Impact:	

C = Current Risk Score

T = Target Risk Score (if Current score above tolerance line)

Mitigating Actions/Controls Already in Place:

Identified and working with strategic partners Identified key relationships and influencing factors Attend industry briefings

Further Mitigating Actions Required to Reach Target Risk Score:

Determi

er Mitigating Actions Required to Reach Target Risk Score:	Responsibility for Action:	Action by:
nine preferred position/partners for structural reform	CEO/Council	
		Year Control of the C

TREAT: **TOLERATE:**

TRANSFER:

TERMINATE:

STRATEGIC RISK REGISTER REPORT

Sustainability of the Shire - Shire is unable to secure the financial, material and human resources required to provide statutory services. Risk:

Chief Executive Officer Risk Owner:

	2	р	r0 4 ω					
-		ike		-	2	က	4	
1 1 2 3 4 4 4 4 4 4 4 4 4 4 4 4 4 4 4 4 4 4	1 2	7	E	mpaci				1

Consequence/Impact:

Council forced into amalgamation or seeks voluntary amalgamation. Shire ceases to exist as an independent entity. Failure to address long term financial position. Failure to deliver priorities. Triggers. What could cause this risk to materialise?

T = Target Risk Score (if Current score above tolerance line) C = Current Risk Score

Mitigating Actions/Controls Already in Place:

Continued communication with Minister LG for future updates

Further Mitigating Actions Required to Reach Target Risk Score:

Review Long Term Financial Plan Communication Minister LG

CEO MCS MCS	
	_

Responsibility for Action: Action by:

TOLERATE:

TREAT:

TRANSFER:

TERMINATE:

STRATEGIC RISK REGISTER REPORT

Workforce Capacity & Capability - Shire is unable to attract and retain sufficiently skilled employees, demand for services Risk:

exceeds capacity of current workforce structure.

Chief Executive Officer Risk Owner:

2	4	က	7	~		-
					7	mnact
		ပ			2	
				L.	က	
					4	
					5	

Triggers. What could cause this risk to materialise?	Triggers. What could Increase in statutory responsibilities without sufficient additional funding cause this risk to Inability to compete for experienced staff. materialise? Consequence/Impact: Services reduced to align with capacity of staffing structure
	Errors and omissions in statutory processes result in liability claims, poor reputation increased costs.

and

C = Current Risk Score T = Target Risk Score (if Current score above tolerance line)

Mitigating Actions/Controls Already in Place:

Workforce plan is in place

Responsibility for Action: Further Mitigating Actions Required to Reach Target Risk Score:

Action by:

MCS

Continually review workforce plan

TOLERATE: V

TREAT:

TRANSFER:

TERMINATE:

STRATEGIC RISK REGISTER REPORT

Economic Development - Inability to capitalise on economic development opportunities including agriculture, tourism, Risk:

woodcraft, recreation

Risk Owner: Chief Executive Officer

rV.	4	က	2	-	1	
		li			2	
	į,	ပ	1-		3	
					4	
					2	

Triggers. What could cause this risk to materialise?	Fractured industry, financial constraints, resource constraints, lack of sustainable employment to
Consequence/Impact:	Increased unemployment Greater demand for Shire support Reduced rate base More closed stores on main street

C = Current Risk Score

T = Target Risk Score (if Current score above tolerance line)

	Place:
	in a
	Iready
	S
	ontro
	ns/Co
	Action
	ating
Ĺ	

Economic development workshops held.
Area being promoted as tourist destination
Support for festivals and events
Community Bus
Iconic Feature – Clocktower
Trails Development - ongoing

Further Mitigating Actions Required to Reach Target Risk Score:	Responsibility for Action:	Action by:
Investigate a relationship with foreign town	CDO	
Improve the occupancy of Main Street – discuss options with owners	CDO	
Produce Economic Development Strategy	CEO	
Increase attractiveness of operating rural smallholdings	CDO	
Community	CDO	

TOLERATE:

TRANSFER:

TERMINATE:

STRATEGIC RISK REGISTER REPORT

Ineffective Governance - Failure to implement and adhere to effective corporate governance and management practices Chief Executive Officer Risk Owner: Risk:

ρ 8

Triggers. What could cause this risk to materialise?	could Inconsistent project management, reliance on external expertise, inconsistent risk management practices	on e	xternal	expertise,	inconsistent	risk
Consequence/Impact:	Legal liabilities and increased insurance claims. Budget overspends, higher running costs. Increased staff turnover.					

C = Current Risk Score T = Target Risk Score (if Current score above tolerance line)

Mitigating Actions/Controls Already in Place:

Polices & procedures in place and reviewed

Responsibility for Action: Action by: CEO MCS Further Mitigating Actions Required to Reach Target Risk Score: Consider implementing contract management training & Risk Management with LGIS

TOLERATE:

TREAT:

TRANSFER:

TERMINATE:

Natural Disasters - Fail to meet legislative requirements and community expectation to prepare, prevent, respond to and Risk:

recover from natural disasters, including community emergency management.

Risk Owner: Manager Infrastructure

	3	2 T	1 2 3	nnact
			4 5	

Triggers. What could cause this risk to materialise?	t could Climate variation, natural disasters, funding constraints, resource constraints, Department or Biodiversity Conservation and Attractions land.
Consequence/Impact:	Increase community and property exposures to disasters. Increased DBCA coverage of prescribed burns around South West

ð

C = Current Risk Score

T = Target Risk Score (if Current score above tolerance line)

Action by: Responsibility for Action: Ξ Further Mitigating Actions Required to Reach Target Risk Score: DFES funded Mitigation Activities - Fire Prevention Review and update emergency management plans. Mitigating Actions/Controls Already in Place: Internal Management Procedures Water for Aerodrome **SWMA** LEMC BCP

TERMINATE:

TRANSFER:

TREAT

TOLERATE:

Risk: Cyber Attack -- Loss or compromising of data

Risk Owner: Chief Executive Officer

					p	ikelihoo
2	4	က	7	-		Ē
					-	Impact
			H		7	.
			ပ		က	
					4	
			. Vi		5	

rt could Internet security fails risk to Attack by cyber hackers	Loss of data Service Interruption Confidential data passed on Professional liability Damage to professional image
Triggers. What could cause this risk to materialise?	Consequence/Impact:

C = Current Risk Score T = Target Risk Score (if Current score above tolerance line)

	by:	
	Responsibility for Action: Action by:	TERMINATE:
Jet		TRANSFER:
Mitigating Actions/Controls Already in Place: Internet security/Firewall protection Education to all users on risks associated with usage of internet Insurance coverage	Further Mitigating Actions Required to Reach Target Risk Score: Annual reviews of security in place Monitoring of website	TREAT:
Mitigating Actions/Controls Already in Place: Internet security/Firewall protection Education to all users on risks associate Insurance coverage	Further Mitigating Actions Required to Annual reviews of security in place Monitoring of website	TOI ERATE: V

Attachment 10.3.2

POTENTIAL CONSEQUENCES / IMPACT

IMPACTS

IMPACTS				
Negligible	Slight	Moderate	Critical	Catastrophic
1	2	3	4	5
\$0 - \$25k	\$25k-\$50k	\$50k-\$100k	\$100k - \$500k	Over \$500k
Contained within the individual service area. Short term impact. Single complaint.	Affects two service areas. Minor impact on public memory. Multiple complaints from single source.	Affects multiple service areas. Medium term impact on public memory. Multiple complaints from multiple sources.	Medium term impact on public memory. Regional/State media coverage	Permanent or long term damage to reputation. Negative national media attention requiring planned response.
Insignificant impact on stakeholders.	Affects only one group of stakeholders.	Affects more than one group of stakeholders.	Affects more than three groups of stakeholders.	N/A
Minimal impact or service disruption to customers. Contained within service area.	Minor impact to customers and customer dissatisfaction. Limited service disruption (up to one week)	Moderate impact to customers and customer dissatisfaction. Limited service disruption (up to 3 months).	Significant service disruption and customer opposition. Unable to deliver normal services.	Loss of capacity to deliver services. Significant customer opposition.
Recommendations for improvement made.	Minor penalty incurred.	Legal action by regulator.	Service taken over temporarily.	Service taken over permanently.
Minor Injury or illness.	Medical attention required e.g. broken bones.	More significant injury, multiple broken bones, or temporary disability.	Loss of limb. Major illness. Multiple serious injuries.	Loss of life, Large scale major Illness.
	Negligible 1 \$0 - \$25k Contained within the individual service area. Short term impact. Single complaint. Insignificant impact on stakeholders. Minimal impact or service disruption to customers. Contained within service area. Recommendations for improvement made. Minor Injury or	Negligible 2 \$0 - \$25k \$25k-\$50k	Negligible Slight Moderate	Negligible Slight Moderate Critical

Attachment 10.3.2

LIKELIHOOD

	LIKELIHOOD	APPROXIMATE PROBABILITY	POTENTIAL TIMING	DESCRIPTION
5	Very Likely	>90%	This week	Expected to occur in most circumstances
4	Probable	55% to 90%	This year	Some controls in place. Will probably occur in most circumstances
3	Possible	15% to 55%	Next year	Previous experience of event or similar event occurring
2	Remote	1% to 15%	Next year to five years	Not likely to occur in normal circumstances
1	Improbable	0% to 1%	Next ten years	Would only occur in exceptional circumstances. No previous occurance.



MINUTES

Audit Advisory Committee

Meeting held on 22 August 2019

UNCONFIRMED COPY

MINUTES

DECLARATION OF OPENING/ANNOUNCEMENT OF VISITORS:

The meeting was declared opened by the Shire President at 4.03 pm

Visitors:

2. RECORD OF ATTENDANCE/APOLOGIES/LEAVE OF ABSENCE: (previously approved)

PRESENT:

Shire President: Cr A Dean

Deputy Shire President: Cr R Mellema

Councillors: R Longmore, N Steer, P Fraser, V Hansen, C Stevenson, C Buckland

David Taylor – Chief Executive Officer

Robin Lorkiewicz – Acting Manager Corporate Services

Jon Jones – Manager Infrastructure

3. RESPONSE TO PREVIOUS PUBLIC QUESTIONS TAKEN ON NOTICE: Nil

4. APPLICATIONS FOR LEAVE OF ABSENCE: Nil

5. PETITIONS/DEPUTATIONS/PRESENTATIONS: Nil.

6. DECLARATIONS OF INTEREST

The Shire President will read out any declarations received relating to financial, proximity or impartiality interests and ask for any further declarations to be made.

Members should make any declarations at the start of the meeting but may declare an interest before the resolution of any agenda item.

7. CONFIRMATION OF MINUTES OF PREVIOUS MEETINGS:

19106 BUCKLAND/LONGMORE

That the Minutes of the Audit Advisory Committee Meeting of the Shire of Nannup held in Council Chambers on 28 February 2019 be confirmed as a true and correct record.

Carried 8/0

- 8. ANNOUNCEMENTS BY PRESIDING MEMBER WITHOUT DISCUSSION: Nil
- 9. REPORTS BY MEMBERS ATTENDING COMMITTEES

10. REPORTS OF OFFICERS

19107 STEER/BUCKLAND

Committee moved to suspend Standing Orders to allow for discussion at 4.07pm.

Carried 8/0

AGENDA NUMBER: 10.1

SUBJECT: Significant Adverse Trend – Operating Surplus Ratio

LOCATION/ADDRESS: Shire of Nannup

NAME OF APPLICANT: Department of Local Government, Sport and Cultural

Industries

FILE REFERENCE: FNC 1

AUTHOR: Tracie Bishop – Manager Corporate Services

REPORTING OFFICER: Tracie Bishop – Manager Corporate Services

DISCLOSURE OF INTEREST: Not Applicable
DATE OF REPORT 9 August 2019

ATTACHMENT: 10.1 – Letter from Office of Auditor General

BACKGROUND:

Section 7.2 of the Local Government Act 1995 requires that the accounts and annual financial report of a local government for each financial year are to be audited by an auditor appointed by the local government.

An amendment to Section 7.12A (4) of the Local Government Act 1995 in August 2017 now requires that a local government must:

- (a) prepare a report addressing any matters identified as significant by the auditor in the audit report, and stating what action the local government has taken or intends to take with respect to each of those matters; and
- (b) give a copy of that report to the Minister within 3 months after the audit report is received by the local government.

Section 7.12A (5) further requires that:

Within 14 days after a local government gives a report to the Minister under subsection (4)(b), the CEO must publish a copy of the report on the local government's official website."

On 28 June 2019, the Department of Local Government, Sport and Cultural Industries (the Department) contacted the Shire to advise that to date a report in accordance with Section 7.12A(4) of the act had not yet been received from this Shire in relation to the significant adverse trend in the financial position as contained in the 2017/2018 Audit Report.

COMMENT:

It is noted that this adverse finding has not been addressed in the manner required by the amendment to Section 7.12 of the Act. However, it is also noted that the trend was reported to Council within the November 2018 Ordinary Meeting of Council. Item 12.7 Acceptance of the Annual Report 2017/18. At this meeting Council endorsed

18187 MELLEMA/LONGMORE

That Council:

1. Accept the Draft Annual Report for the Shire of Nannup for the year ended 30 June 2018 as required by section 5.54(1) and 5.54(2) of the Local Government Act 1995.

It was also included within the Audit Committee meeting of 27 November 2018 where the findings were discussed with Council's lead Auditor, Mr Tim Partridge.

At both meetings it was noted:

"... the Auditors report of a significant adverse trend in the financial position. This was in relation to the Operating Surplus Ratio(OSR). The OSR is used to assess if a local government has sound long term financial plans, in particular in regards to asset management and the community service levels. While it is obviously less than ideal to receive a negative ratio, the reality is that this ratio is based on total own source revenue being able to be used to fund capital expenditure, transfers to cash reserves and to reduce debt.

Given Council's reduced capacity to rate 85% of land within the Shire of Nannup it is extremely difficult to meet the basic benchmark of 1% - 15%. As per the Department of Local Government guidelines, in order to meet this benchmark Council will need to consider increasing rating capacity by the negative amount to achieve a break even operating result for that given year. In this year's Annual Statements this would mean a 14% rate increase. While this would, no doubt, be an extremely unpopular decision, it does draw light on the fact that Council needs to consider increased rating over time to ensure that it remains sustainable and has funds available to cover capital spending and maintenance issues for all of Council's assets. The ratio also highlights the difficulty in achieving a basic standard as per the Department of Local Government guidelines for Councils that do not have a large fees and charges basis as a means of revenue. Officers will begin to look at ways in which this can be achieved starting with looking at a rating strategy in the new year to clarify how this required increase may be achieved in the long term....

As indicated previously, the ability of small local government to achieve this ratio is extremely unlikely. This is in part as a result of our rating capabilities but also a result of depreciation being included with this calculation. Included within depreciation is not only buildings and plant but also Council's infrastructure network. It is a well-known fact that rural local governments, as a result of this inclusion, struggle to fully fund asset depreciation via own source revenue. As a result, there remains a reliance on grant

funding such as Regional Road Group and Roads to Recovery to assist with asset renewal expenditure.

It is understood that the majority of rural local governments have not had an Operating Surplus Ratio that met the standards set by the Department, and there is an indication by the Auditor General that this benchmark may need review.

Disregarding the reality that it is not a short term objective for Council to be in a position to achieve the current benchmark for this ratio, Officers would recommend the following actions towards working to this benchmark:

- 1. A full review of Council's asset depreciation expenditure is undertaken. Specifically, a review of each individual Council asset (at component level) of its condition, useful life, remaining useful life and residual value.
- 2. As part of the initial budgetary preparations, Council will be undertaking the annual review of its Long Term Financial Plan. Included within this review will be discussions looking at ways to improve this ratio.
- 3. A full review into all operating expenses offset against all operating revenue streams is required. This should result in Council obtaining an awareness of potential service level cuts that would be required to meet an acceptable ratio based on current benchmark.

However, even after completing these actions, it is quite likely that the Operating Surplus Ratio will remain at levels below the "standard", due to cost pressures and limited revenue sources.

sources.
STATUTORY ENVIRONMENT: Nil
POLICY IMPLICATIONS:
Nil
FINANCIAL IMPLICATIONS:
Nil
STRATEGIC IMPLICATIONS:

Nil

AUDIT COMMITTEE RECOMMENDATION:

- 1. That Council receives this report on the significant matter of an adverse trend in the Operating Surplus Ratio raised in the 2017/2018 Audit Report;
- 2. That Council accepts Officer recommendation to pursue the actions detailed above as time permits; and
- 3. That Council authorises the CEO to forward a copy of this report to the Minister and publish the report on Council's official website.

19108 STEER/BUCKLAND

Committee moved to reinstate standing orders at 4.11pm:

Carried 8/0

19109 MELLEMA/HANSON

- 1. That Council receives this report on the significant matter of an adverse trend in the Operating Surplus Ratio raised in the 2017/2018 Audit Report;
- 2. That Council accepts Officer recommendation to pursue the actions detailed above as time permits; and
- 3. That Council authorises the CEO to forward a copy of this report to the Minister and publish the report on Council's official website.

CARRIED (8/0)

11. QUESTIONS BY MEMBERS OF WHICH DUE NOTICE HAS BEEN GIVEN: Nil

12. CLOSURE OF MEETING

There being further business to discuss the Shire President declared the meeting closed at 4.15pm.

Attachment 12.1.1

Register of Delegated Development Approvals

Application Number	Owner's Name	Applicant's Name	Assessment Number	Property Address	Type of Development	Works or Use	Proposed cost of development	Date Received	Advertised	Issue Date	Authority
2019/25	Melissa Harrsion	Brett Hall	A906	Lot 6 (4334) Graphite Rd, Carlotta	Oversize outbuilding with reduced boundary setback (8m)	Works	\$19,500.00	31/05/2019	No - consent from neighbour provided	5/06/2019	Delegated - CEO
2019/26	Wheatley Unit Trust Pty Ltd	Friends of Donnelly Village Inc	A1654	Lots 301 & 302 Sears Rd, Donnelly River	Sign application	Works	\$34,400.00	8/06/2019	No - direct consultation with DPLH	21/06/2019	Delegated - CEO
2019/22	Ernest & Wendy Gizzarelli	Ernest & Wendy Gizzarelli	A427	Lot 15 Warren Rd, Nannup	Additional use - fuel depot	Works & use	\$8,000.00	10/05/2019	Yes - 6 weeks	2/07/2019	Delegated - CEO
2019/27	Wayne & Rhonda Williams	Wayne & Rhonda Williams	A1434	Lot 29 (29) Griffiths Rd, Nannup	Oversize outbuilding with a reduced boundary setback	Works	\$3,000.00	18/06/2019	Yes - 2 weeks	05/07/209	Delegated - CEO
2019/24	Shire of Nannup	Nannup Arts Council	RES3708A	Lot 31 Forrest St, Nannup	Sign application	Works	\$150.00	30/05/2019	Yes - 2 weeks	24/07/2019	Delegated - CEO
2019/28	Malcolm & Lucia Cole	WA Country Builders	A522	Lot 11195 (6913) Vasse Hwy, Carlotta	Caretaker's dwelling	Works & Use	\$215,268.00	25/06/2019	Yes - 2 weeks	24/07/2019	Delegated - CEO

Attachment 12.2.1



Attachment 12.2.2

Phil & Tricia Hewitt 48 Nursery Road, East Nannup P.O. Box 359, Nannup W.A., 6275 15-January-2019

Shire of Nannup Adam Street P.O. Box 11, Nannup, 6275

Attention: Ms Jane Buckland, Development Services Officer

Dear Jane.

Further to your discussion with Tricia, please find attached the completed Notification/Registration Form, which once approved, will enable us to offer a Bed and Breakfast (B&B) establishment, at the above address.

We will be offering 2 rooms, each with en-suite and separate entrance.

Kindly note that with our breakfast, we intend to offer to our guests home made produce such as jams, preserves, pickles and marinades, together with our excess seasonal fruit and vegetables. We would like to take the opportunity to also offer them for sale at our Keladry Farm outlet (see below) and via a local market stall some time in the future.

We would also eventually like to be able to offer such things as Devonshire teas using home made jams etc, to our visitors, together with picnic hampers and barbeque packs. Tricia is in the process of acquiring a food handling certification.

In the not-too-distant future, we would also like to establish a cottage industry here on the property, with a nursery and craft area. We will, at the appropriate time, apply for permission to erect an office/display, constructed from a shipping container placed near the existing barn, with a shelter for the nursery plants.

We propose to sell seedlings, potted plants, hanging baskets, craft works and garden ornaments. Tricia is a glass artist (fusing and slumping).

Incidentally, how do we proceed with getting the "tourist spot" highway signage, pointing to our B&B?

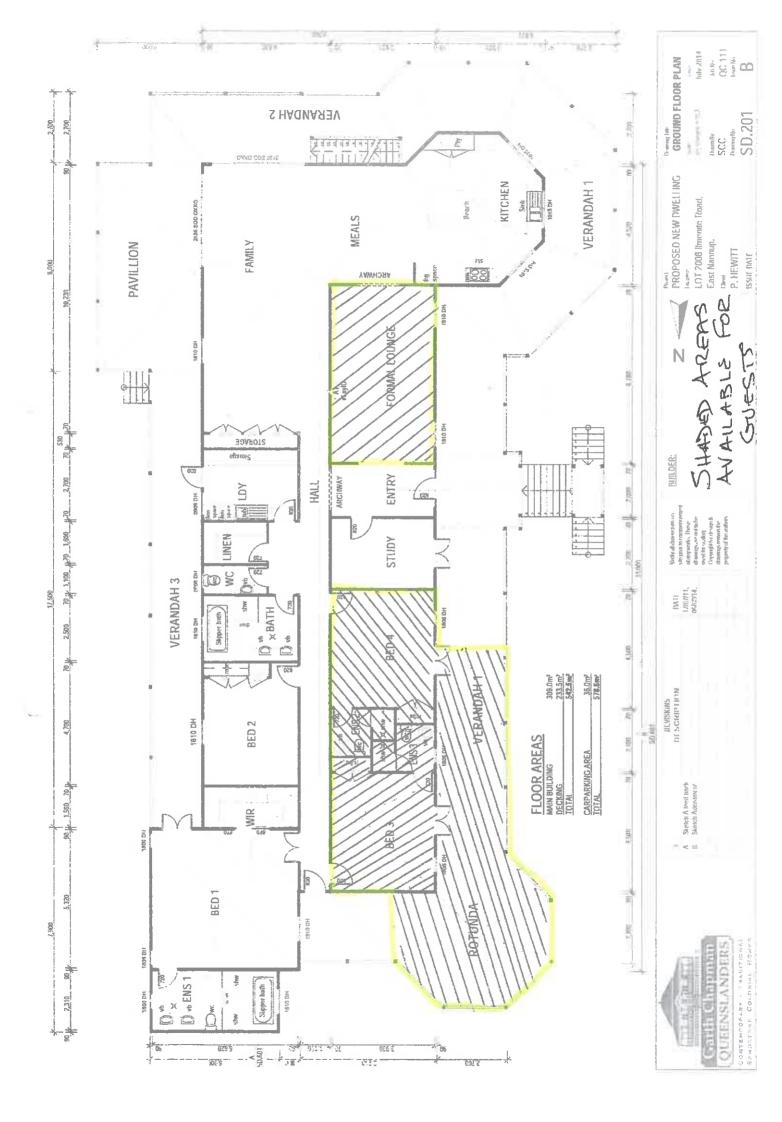
I hope this clarifies our intentions. If there is anything more you require from us, please don't hesitate to call either Tricia or myself.

Thanking you for your assistance in this matter.

Regards

Phil Hewitt - 0451 995 827 Tricia - 0432 913 964.







Phil & Tricia Hewitt Keladry Farm 48 Nursery Road, East Nannup, 6275 P.O. Box 359, Nannup, 6275 20 June 2019.

Jane Buckland Development Services Officer Shire of Nannup Adam Street, Nannup.

Dear Jane.

Ref: our recent correspondence regarding our application to start a Bed and Breakfast facility at the above address and the requirement for a Bushfire Management Plan as part of the approval process.

Thank you for your response to my letter regarding the reassessment of the DFES zoning of Bushfire Prone Areas on our property at the above address.

Of course, I am supportive of the requirement for a BMP, but believe the level of assessment can be reduced (to Level 2) due to measures already (and proposed) to be undertaken, notwithstanding the issue of rezoning.

In mitigating our exposure to and risk from, a bushfire on our property, since we purchased it in 2009, we have done the following:

- rezoned the property to rural pursuits from the 20-chalet zoning approval given to the previous owner. This reduces significantly the number of potential visitors/guests on site at any one time and therefore, the associated personal risk
- cleared and returned to pasture, approximately 30 acres, upon which our house, barn and other infrastructure sits
- renewed the fire breaks that adjoin my neighbours (north and east) and Nursery Road
- have retained 10% of water in the rain water tanks for fire fighting purposes (nearly 20,000 litres) and added camlock fittings for fire hose fittings. Another water tank of 22,500 litres is also available.
- added "no trespassing" signs at the entrances/exits that have significantly reduced the vehicular traffic transiting our property via Nursery Road
- assembled a trailer-based 1,000 litre fire fighting unit with 6.5HP pump and hose
- planted (and will continue to plant) fire retardant trees around the property boundaries
- had rebuilt and increased height of the dam wall, so that the Nursery Road dam can now capture even more water (estimated at 25m litres). This water can be drawn during a bushfire emergency.

Please note that we have reduced the onsite fuel under our BAL19 rating below those limits recommended, within both the Building Protection Zone (BPZ) and Hazard Separation Zone (HSZ).

In addition, once we have established our B&B, we will:

• very clearly document the routes of escape from Keladry Farm; be it Brockman Highway (east and west); Ilmenite Road (east) or Uranium Road (south) in our Emergency

Evacuation Plan (BEEP); part of our guest literature.

- In the event of a bushfire in the vicinity of East Nannup, inform guests that DFES has issued a bushfire warning "Advice", so that they may make an informed decision on preparing to depart.
- immediately direct any guest/customer to the safest escape route in the event of a Watch and Act issued by DFES. Depending on direction chosen the route may be guided to avoid guests getting lost.
- There will be no guests or members of the family remaining on the property if an Emergency is issued by DFES, other than those who chose to stay and actively defend,

I have requested a quotation from a BMP practitioner who is applying for his Level 2 accreditation. I confirm that I will seek to work with him to already establish the requirements for a BMP and get him to endorse this once he has achieved Level 2.

Again, many thanks and great appreciation for your assistance in helping us get our B&B started.

Yours sincerely.

Phil and Tricia Hewitt

Attachment 12.2.3



8/7/2019

Shire of Nannup P.O.Box 11 Nannup W.A. 6275.

To Jane Buckland, You're Ref: A1244

Subject:

Regards the Development Application- Lot 2008 (48) Nursery Rd East Nannup Proposed Bed and Breakfast.

In response to your letter 26 /6/2019 we wish to advise that we have no objections to the Hewitt application for Bed and Breakfast and future ventures on their property wishing them every success.

Yours truly, Dave Siroen.

Director Norton Hydraulics Pty Ltd

P.O.Box 355

Nannup W.A. 6275

Jane Buckland

From:

Rachael Wedd <rachael@abrus.com.au>

Sent:

Thursday, 11 July 2019 3:56 PM

To:

ShireofNannup

Subject:

Development Application Lot 2008 (48) Nursery Road

Attn: Jane Buckland

Dear Jane.

Please accept this email from both Stephen and myself as supporting of the proposed DA from Phil and Patricia Hewitt (your ref: A1244).

We have no objection to the proposed DA.

Rachael Wedd

Director

Abrus Consulting Pty Ltd

Mob: 0429137757

PO Box 186 Nannup WA 6275

www.abrus.com.au



Steve Ucich PO Box 36 Nannup WA 6273

Dear Jane

Thank you for your letter dated 26/6/19 regarding proposed Bed + Breakfast at 48 regarding proposed Bed + Breakfast at 48 Nursery Road, and to the Nursery proposed In Phil and Tricia Hewitts letter.

I have no objections to the B+Bor to the Nursery.

My only concerns are the increased traffic and the maintenance of the dirt traffic and the maintenance of the dirt

In the past this has been my responsibility.

Previously I have requested the shire freviously I have requested the shire to grade the road. On occasions this to grade the road I had to arrange was declined and I had to arrange for the road to be graded myself. for the road to be graded myself. Should the B+B and Nursery go ahead, Should the B+B and Nursery go ahead, I ask that the road be bitumened.

I ask that the road be bitumened.

I am willing to contribute a portion of I am willing to contribute a portion of these costs as it benefits all.

Hower Sincerely & Much.

Attachment 12.2.4

Policy Number:	LPP 004
Policy Type:	Local Planning Policy
Policy Name:	Bed & Breakfast

Authority: Shire of Nannup Local Planning Scheme No.3

OBJECTIVE

This policy aims to facilitate the provision of high standards of Short Stay/Home Style accommodation in various locations to encourage tourism whilst maintaining the amenity of those locations for permanent residents.

DEFINITION

The Shire of Nannup Local Planning Scheme No. 3 (LPS No. 3) defines Bed and Breakfast accommodation as follows:

"Bed and Breakfast accommodation means a dwelling, used by a resident of the dwelling, to provide accommodation for persons away from their normal place of residence on a short-term basis and includes the provision of meals."

Note:

Where a premise accommodates more than six (6) persons exclusive of the family of the keeper, it shall be defined as a "lodging house" and is required to comply with the provisions of LPS No. 3, Health (Miscellaneous Provisions) Act 1911 and the Shire of Nannup Health Local Laws 2003.

POLICY

The establishment of Bed and Breakfast accommodation within the Shire of Nannup is to note the following:

Locations/Zones

A Bed & Breakfast may only be established in areas designated within the Zoning Table that forms part of LPS No.3, which requires approval by the local government as a "D" use. A Bed & Breakfast use is not permitted in the Industry Zone or where specifically excluded in a structure plan.

Appearance of Dwelling

The use of Bed & Breakfast accommodation shall be incidental to the predominant use and nature of the dwelling. The appearance of the dwelling shall remain residential and shall not impact adversely on surrounding properties.

Minimum Standards /conditions for Bed & Breakfast Accommodation:

Maximum rooms

Maximum 3 guest bedrooms for guest purposes (maximum 6 adults), with a separate bedroom for the owner/manager.

Water

Adequate water supply is to be provided for ablutions, cooking and drinking that meets the Australia Drinking Water Guidelines. Additionally, adequate water for fire-fighting purposes is to be provided.

General Issues and Requirements

In determining the suitability of a Bed and Breakfast proposal, the local government shall take into consideration the following issues and requirements:

- 1. Potential impact on the adjoining properties and surrounding residential area.
- 2. Appropriateness of accessibility by vehicle or as required by walking and cycling.
- 3. Car parking to be provided on site is one (1) car bay for every two guest rooms and two (2) spaces for the dwelling itself. Where an uneven number of guest rooms exist, the number of car bays provided for guest rooms is to be rounded up to the nearest whole number.
- 4. The provision of adequate emergency management response.

Approval Conditions

The following conditions (not limited) will apply to all Bed and Breakfast Accommodation applications on approval:

- 1. An approval shall not be transferred or assigned to any other property.
- 2. Bed and Breakfast Accommodation shall not be used as a lodging house or for permanent accommodation.
- 3. A sign, subject to the provisions of the local government's Sign Policy, may be erected on-site subject to the approval being granted by the local government.
- 4. Smoke alarms to be installed in accordance with the Building Code of Australia.
- 5. Car parking is to be provided on-site.
- 6. No facility for cooking or laundry facilities will be permitted within the rooms.

Change of Ownership

Local government planning approval will not be forfeited in the event of change of ownership of the premises. However notification to the local

government of the intentions of any new owners of these establishments is required to enable the local government's records to be updated.

Related Policies	LPP 020 Developer and Subdivider				
	Contributions				
	LPP 021 Bush Fire Management				
Related Procedures/					
Documents					
Delegation Level	CEO, Building Surveyor, Development				
	Services Officer				
Adopted:	OM 22 April 2010.				
Reviewed:	OM 25 January 2018				



Shire of Nannup Cultural Plan









May 2019

Effective From:	
Expires on:	
Next Review:	
Adopted by Council:	

Contents:

Introduction

Executive Summary

• Key Recommendations

Background

Methodology

- Community Consultation
- Challenges

The Cultural Plan

- Places
- Spaces
- Community

Conclusion

References

Disclaimer:

Any representation, statement, opinion or advice, expressed or implied in this report is made in good faith and on the basis that the proprietor and agents are not liable (whether by reason of negligence, lack of care or otherwise) to any person from any damage or loss whatsoever that has occurred or may occur in relation to that person taking (or not taking) as the case may be, action in respect to any representation, statement, or advice referred to in this document.

Relevant professional advice covering the various scopes of the projects should be obtained before applying information contained in this document to particular circumstances.

Economic & Community Development Officer Louise Stokes

Introduction:

The Shire of Nannup's Community Cultural Plan is an exciting and valuable document that captures our community spirit, our visions, aspirations and achievements through our decades of progress.

Culture is increasingly being recognized as essential to prosperous, livable and sustainable communities in the 21st century.

Cultural planning supports local economic development and encourages municipalities to integrate cultural planning into their daily business; to emphasize local arts, cultural industries, heritage and libraries as we plan for the future of our communities. Culture adds to the wealth of a community in many ways, such as attracting tourists, creating jobs, revitalizing neighbourhoods and attracting new businesses.

The Nannup Shire presents us with a mosaic of different land uses which range from the heritage of our town site through to our majestic Jarrah, Marri and Karri forest to the rolling farmlands, river valleys and onto our wild and rugged coastal landscapes. These areas will come under increasing pressure in years to come so it is important for us to carefully plan and prepare for the years ahead.

This further highlights the importance of this plan and the need for community participation to ensure its viability and action, due to limited resources and funds of Council. The plan will be a living document that will be reviewed and updated at regular intervals.

Thank you to all community members from across a wide section of our Shire for their valued input through their thoughts and aspirations, all of which are necessary to make this a workable document. The people involved were from a wide cross section of our community encompassing both our younger generation and senior members of our community.

Comment and new activities are welcome at any stage, these are retained on file and considered when the plan is reviewed.

Executive Summary:

Culture is around us in our everyday lives. It encompasses our history, customs, topography and architecture. It is everything that contributes to the quality of our lives and gives our lives meaning and enjoyment. Culture in its widest sense defines what matters to people and communities. It is the way of connecting the present, past and future into a recognisable identity.

Cultural Planning is a strategic process which highlights the values of culture in a community in a way which relates to the Shire's policies and planning. The plans should provide recognition of the distinctive needs and desires of the different cultural groups in the community and encourage grassroots participation. For the Local Government, the plans legitimise and promote the roles of facilitation, liaison, research, planning, coordination of services and project management.

Enacting the Cultural Plan is a community responsibility. It is an informing document to the Council's Strategic Plan 2017 -2027 and is an asset for community groups seeking funding for projects.

Vision.

"To foster a community that acknowledges its heritage, values and lifestyles whilst encouraging sustainable development."

Mission Statement

"The Shire of Nannup will deliver quality services, facilities and representation in order to achieve our Vision."

Key Strategic Objectives

- To foster community involvement and information exchange in Council and community activities and functions.
- To adequately plan for future development in terms of sustainable economic, environment and social factors.
- To maintain and further develop the Garden Village theme of Nannup and to ensure the high standard of public parks and reserve areas in the community are maintained and improved upon.
- Encourage and promote tourism and tourism related development within the district and region.









Key Recommendations completed 2010-2015.

RECOMMENDATION 1: Establish a local bridle trail network that links historical timber mill settlements.

RECOMMENDATION 2: Document and signpost the heritage stock routes to the coast.

RECOMMENDATION 3: To re-position the flood markers onto another tree near the Old Railway Bridge with an interpretive display erected that also details all the trails of the region.

RECOMMENDATION 4: Implement the Tree Recognition program and the Nannup Tree Trail.

RECOMMENDATION 5: To ensure that the Garden Village identity is preserved and the quaintness and historical nature to the townscape remains authentic and valued, with plaques established at historic properties within the townsite.

RECOMMENDATION 6: Continue development of infrastructure at event venues throughout the town as per Council budget allocation, community group contributions and grant funding availability.

RECOMMENDATION 7: To design and construct a heritage interpretation of the Jalbarragup Bridge using as much of the original bridge timbers as possible. This interpretation to be integrated into the design and construction of a picnic area on the northern side of the Blackwood River once the new bridge has been constructed.

RECOMMENDATION 8: To develop Tank 7 as a picnic and lookout site with telescopes and distance markers. The future inclusion of a downhill mountain bike course to be considered in the design. This development is to be undertaken as a joint project with Department of Environment and Conservation and the community subject to funding availability.

RECOMMENDATION 9: To develop a Tiger Trail including sculptures, the 'Ode to the Thylacine' poems and interpretive information about the thylacine.

RECOMMENDATION 10: Undertake a time capsule project of Nannup.

RECOMMENDATION 11: Collect the oral histories of senior residents and identities of our town.







Key Recommendations from Consultation 2019

RECOMMENDATION 1: To document and interpret the timber industry and mill sites in the region, including the personalities and generations of families that have worked in forestry.

RECOMMENDATION 2: Document where old bridges were constructed in the region and interpret the town swimming pool in the Blackwood River, near the Riversbend Caravan Park.

RECOMMENDATION 3: Map the Nannup scarred trees and original Bibbulmun track north of town and to the Boranup Forest.

RECOMMENDATION 4: Document the Indigenous history of the region.

RECOMMENDATION 5: Document wildflowers, birds and flowers of the area and promote them, including the extension of the Foreshore Park (Single Men's Hut site) and the planting of native flora.

RECOMMENDATION 6: Develop and promote a local Art Trail (similar to the Margaret River Open Studios)

RECOMMENDATION 7: Design and create murals on the walls of Eziway and the Liquor Store.

RECOMMENDATION 8: The Arboreta's at Willow Springs and Asplin Road to be conserved, interpreted and promoted.

RECOMMENDATION 9: Continue development of infrastructure at event venues throughout the town as per Council budget allocation, community group contributions and grant funding availability.

RECOMMENDATION 10: Undertake a youth arts program focused on the Foreshore Park.

RECOMMENDATION 11: To formalise the name of the Village Green and to signpost it appropriately.

RECOMMENDATION 12: To undertake community consultation to formally adopt a name for the area between the Old Roads Board building and Melo Velo.

RECOMMENDATION 13: To develop the Ellis Creek Mill site in conjunction with Department of Biodiversity Conservation and Environment and community groups, whilst consulting with neighbouring properties.

RECOMMENDATION 14: In consultation with youth investigate upgrades to the skate park, with cultural features incorporated into the design.

RECOMMENDATION 15: Heritage buildings vested with Council are moved from the disposable asset register and a maintenance schedule is developed and initiated.

RECOMMENDATION 16: Establish Gussie's Mill as an eco-tourism site with free camping.

RECOMMENDATION 17: The Mill at Donnelly River Village conserved and promoted along with cultural and heritage buildings and sites in the townsite.

RECOMMENDATION 18: Relocate the giant log in the Caravan Park to the Arboretum and re-install the plaques to the log that are currently stored in the Historical Society.

RECOMMENDATION 19: Develop a permanent exhibition based on the Thylacine, telling the story of the Nannup Tiger, including its alleged extinction and the risk that faces other endangered flora and fauna by the impact of both white man and introduced species.

RECOMMENDATION 20: Market Nannup as a cultural and artistic centre of the South West, whilst fostering the development of individual artists through partnerships with community groups.

RECOMMENDATION 21: Collect the oral histories of senior residents and identities of our town.

RECOMMENDATION 22: Undertake a youth arts project to create sulo bin stickers that promote Nannup.

RECOMMENDATION 23: Establish Nannup as a centre of excellence in textile artworks and develop a textiles festival.

RECOMMENDATION 24: A database of public artwork is established, with key sculptures moved from the disposable asset register, with insurance and maintenance schedules adopted. Develop and promote a sculpture trail around Nannup.

RECOMMENDATION 25: Establish a creative hub in partnership with the Nannup Arts Council.

RECOMMENDATION 26: In partnership with the Creative Corner establish a program of professional development workshops and performance/mentor opportunities in Nannup for musicians.

RECOMMENDATION 27: A Percent for Art program is developed for new subdivisions.

RECOMMENDATION 28: Identify a location for Nannup specific artefacts and memorabilia to be stored and renovated.

RECOMMENDATION 29: Complete the Significant Tree project.

RECOMMENDATION 30: Conserve and preserve the boiler at the Recreation Centre (currently stored at the Depot)

Environmental Scan:

This plan focuses on identifying and documenting community perceptions and visions for the purpose of preserving, promoting and protecting our cultural values within the Shire of Nannup.

To encourage community members to take ownership of this document, a conscious effort has been made to not use acronyms and 'Government language' throughout the plan.

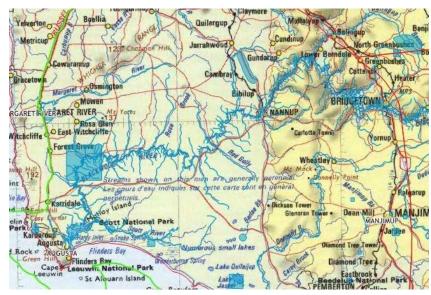
History

Aboriginal cultural significance is not restricted to what we term a 'site' as all waterways, including rivers, chains of lakes or water holes, are considered to be Dreaming trails by the Nyungar people and that there are paths to follow between one place and another. Interconnected water sources are considered part of the same spiritual energy, created by the Waugal, the Rainbow Spirit who had the shape of the serpent, with the mighty sweep of his tail, is the spirit and the creator of all the water ways – underground waterways, and the rainbow. The Waugal created the Blackwood River, the aquifer and the Yaragadee.

Nannup was an important meeting place for the four different local family groups; Wardandi, Pibbelmen, Minang and Kaneang to gather. It is understood that the Wardandi people's country took in Busselton to Margaret River and Nannup with the Blackwood River being the boundary between the two clans. The Pibbelmen's people's country ran to the south of the Blackwood River to Donnelly River and Broke Inlet to Augusta. The Minang would travel from the Southern forests and Kaneang from Eastern Black Hills to meet celebrate and trade. Territories were bordered by natural landscaped such as rivers, valleys and hills. Travel routes would usually follow waterways, known as inherited songlines.

The Nyungar people would carry a handmade 'Meero' which had a map carved or painted on it showing the designated hunting and gathering region of its owner.

In the Shire of Nannup we see evidence of the scarred trees near Cambray that were used to make the 'meero'. Nyungar people would travel the land determined by their six seasons, spending the summer on the coast and travelling up the Blackwood River to Nannup Brook where they would camp over winter and then when the river subsided, travel north to Busselton and then south to Donnelly and across to the coast at Margaret River.



There are 35 registered heritage cultural

Nyungar sites within the Shire of Nannup which includes Lake Jasper, the Kybra site on private property, artefacts, ceremonial sites, engravings, burial sites, scarred and modified trees, mythological and historical sites. A full register with maps is stored on the Department of Indigenous Affairs website.

Lake Jasper is an important archaeological site for Indigenous culture. The lake was originally much smaller and there is archaeological evidence of camp sites around the edge of the lake and many artefacts have been recovered from the lake. Although there is no written or oral records of Nyungar hunter – gatherer groups in this district, a dozen place names of Nyungar origin are in use there. Lake Jasper was named to commemorate the death in 1864 of an infant son of one of the region's British seller families.

Aborigines helped the first European settlers as they explored along the Blackwood River in 1834 to source fresh water and food. A small party headed by Thomas Turner set out from Augusta to trace the Blackwood

River upstream to its source. Nannup is reportedly named after one of the Aboriginal guides on his expedition and means "place to stop and rest".

The first settlers arrived in Nannup in the early 1860's to take up pastoral runs. Early families took up land at Biddelia, Balingup Road, Darradup, Cundinup and East Nannup. The early farmers milked cows, bred horses and later produced fat lambs which were brought to the area from interstate.

Coastal runs were had by most of the cattlemen who alternated their cattle between the inland and the coast between the Donnelly and the Blackwood. If they left their cattle on the coast too long they would start to lose weight and become weak due to the lack of phosphorous and cobalt that was available in the heavier soils back inland. Evidence of the established stock routes can be identified today by a number of wells, small holding yards and huts enroute.

The Group Settlement scheme began in the area and rough tracks constructed, linking neighbouring townships. About 50 metres north of the current river crossing was an old Marri tree and settlers from the Warren River and Nelson Grange near Bridgetown would meet for the trip to Busselton and on their return would have a final drink at the tree before heading off to the Warren and the Grange. The two roads have since been called Warren Rd and Grange Rd.

Ticket of leave convicts were used to help clear the land and build houses, roads, bridges and yards for the cattlemen and early settlers. In 1866 a bridge was built using convict labour was built across the Blackwood River, providing access to a small number of outlying farmers and more remote settlers. On January 9th 1890 the townsite of Nannup was officially declared.

The township of Nannup has a truly agricultural base with the first shop located on the Northern side of the traffic bridge at "Macroon". The first Town Hall was built by the Farmers and Graziers of the district from the timber they retrieved from their land clearing operations. The farmers and Graziers petitioned the State Government for finance to extend the Railway line to Nannup because of the potential for the dairy and potato industry and the fact that there was also a timber resource to be had. The line was opened in 1909 and Barrabup Mill commenced in 1908. This closed in 1925 and the timber industry moved to the present site, where Nannup Timber Processing now operates. The Farmers and Graziers Association also sought and received Government finance for the Recreation ground and a new school.

The Scott River area was part of the coastal runs and later in the 1950's and 60's the land was thrown over as Conditional Purchase lots for the expansion of agriculture buy the West Australian Government.

Perth was once 17-20 days away from Nannup by horse and buggy. Today with the new Forest Highway the journey takes two and a half hours. With the restructure of the timber industry, viticulture, aquaculture and tourism businesses now diversify the economic base of the Shire.

Nannup with its population of about 1,300, has kept that old country town image, even today it is untouched by the developments that are dominating the coastal towns. Buildings have been preserved with their heritage features intact and a visit to our town is like stepping back into history.

Methodology:

Community Consultation:

Over the past five years feedback has been received in preparation for consideration and inclusion into the current plan.

Consultation has recently been undertaken with the following organisations through one on one meetings, group facilitation and feedback forms:

- Nannup Music Club,
- Members of the Donnelly River Village Board of Management,
- Nannup Garden Village,
- Nannup Arts Council, and
- Nannup Historical Society.

A drop-in session to the Shire office was hosted, promoted through the Nannup Telegraph, on social media and on posters displayed around town.

A meeting was held with coordinators of the Creative Corner, based in Margaret River which is a government initiative to support the development of arts and culture in the South West.

Engagement with students and youth has been facilitated through the Student Council at the Nannup District High School. Students were invited to provide feedback on the following questions:

- What do you value about Nannup?
- What would you like to see in Nannup in the next 5 years that is artistic and not already in place?
- If you could choose a public art work project to do in Nannup what would you choose?
 - Mural project
 - o Trail signage
 - Telegraph Pole project
 - Bin sticker project
 - Something at the Foreshore Park
 - o Other.

Students from Kindergarten to Year 3 were invited to draw a picture about what they loved about Nannup.









Cultural Assets:

- -Historical Mill settlement areas (Ellis Creek, Willow Springs, Carlotta, Barrabup, Sussex, Bidelia, Wheatley)
- -Historic railways linking mill sites to settlements and landings
- -Blackwood River
- -Early settlement transport (horses, timber haulage)
- -Garden area between Melo Velo and Old Roads Board Building
- Clean air, healthy water, healthy foods, natural environment
- -Heritage and old buildings
- -Brockman St arboretum
- -Hills around the Blackwood Valley region
- -Nannup War Memorial
- -Bowling Green in its current location
- -Jacaranda trees down the main street
- -Road bridges over the Blackwood River
- -Country charm and elegance
- -The view down Warren Rd
- -Town Hall building
- -The mystique of the Nannup Tiger
- -Being able to see the stars at night time
- -Black Point and White Point
- -Donnelly River
- -Heritage stock route from Nannup to coast
- -Rural and coastal landscapes
- -Ellis Creek
- -Lake Jasper
- -Barrabup Pool
- -Donnelly River squatter shacks

- -Old mill vault near Barrabup Pool
- -Art and Garden culture
- -Members of the community
- -The peace, quiet and calming environment
- -Our location in the South West
- -Main street weather board buildings
- -Mill town buildings
- -Old Road Board buildings and photos
- -Local bushland
- -The community feeling with a small population
- -Personalised services
- -Nannup Amphitheatre
- -Flood Tree
- -Cultural knowledge and local skills
- -Flora and fauna, orchids, birds, wildflowers
- -Fire towers around the region
- -Chimney stack on Vasse Hwy
- -Dog & Tea roses on Grange Rd
- No graffiti around town
- Sitting in the cafes
- -Mill precinct
- -Bibbulmun Track
- -Local characters in town
- -Weekend markets
- -Traditions including shops closing on weekends
- -Volunteers
- -Timberline Trail out to Barrabup
- -Quigup townsite
- -Cemetery
- -Library

- -History and heritage
- -Churches in town
- -Community activities
- "Hippy era"
- -Indigenous culture
- -Totem project at Foreshore Park
- -The "feel" of Nannup, coming home
- -Local events "Woodaburrup Cup"
- -Relationships within the community
- -Carlotta history and group settlement
- -Indigenous sites on Dunnet's property
- -Village Green and ANZAC memorial

- -Quaint village feel
- Asplin Arboretum
- -Garden Village Theme
- -Tank 7
- -New Years Day Cricket game
- -Summer crossing 'open picnic'
- Old Railway bridges
- Nannup Music Festival
- Bush around town
- Friendly nature of the people
- Peace and quiet
- Old School site (Gussie's Mill)

Challenges

- Local, Regional and State Planning Policy that doesn't recognise the heritage values of local areas
- Planning controls that restrict land use so that people can't engage in activities consistent with heritage values (trail development restricted to cyclists and walkers
- New residents demanding changes often not wanted or desired by the rest of the community who may not be as vocal
- -Salt in the Blackwood River
- Cultural buildings and public artworks on Council's Disposable Assets list
- Increased water restrictions, lower rain fall, shortage of fresh water and increased heat in summer
- Absentee landowners
- Half-finished subdivisions

- -Lack of finances to complete projects
- -Blackberry and weed invasion
- -Attracting young families to town
- -Closure of Nannup Timber Mill
- -Volunteer burnout
- -Legislation that impacts on events and festivals
- -Number of tourists to town and impact on natural environment sites
- -Lack of finances to maintain and protect cultural sites
- -Encroachment by development on cultural sites

The Cultural Plan

Spaces:

The Blackwood River and forests are an integral part of Nannup's history and culture. Floods have been recorded regularly since 1913, with the most recent significant flood in 1982 when much of the townsite was under water. The Flood Tree near the Old Railway Bridge records the annual water level with markers placed on the tree.

The abundance of quality hardwood timber led to a number of timber mills in the region including settlements at Barrabup, Ellis Creek, Sussex, Willow Springs, Carlotta, Bidelia and Wheatley. Exhaustion of concession areas and the transfer of operations to Nannup led to the dismantling of the mills in 1925 where the timber industry is still alive today at Nannup Timber Processing. The Nannup Arboretum on Brockman St is the result of an experimental planting of trees to see which ones thrived in the area. The Asplin Arboretum was planted on Mt Folly from 1968 - 1972 by the Forestry Department to determine the most adaptive pine trees for production.

Many residents live in this area because of their connection to the forests and the river. The impacts of fire and floods are constant considerations with events and our day to day lives. Community members value the heritage associated with the river and the forest and acknowledge the difficulty faced by the early settlers.

The following recommendations are a combination of "carry forward" and outcomes of community consultation and identified projects that could be developed:

RECOMMENDATION 1: To document and interpret the timber industry and mill sites in the region, including the personalities and generations of families that have worked in forestry.

RECOMMENDATION 2: Document where old bridges were constructed in the region and interpret the town swimming pool in the Blackwood River, near the Riversbend Caravan Park.

RECOMMENDATION 3: Map the Nannup scarred trees and original Bibbulmun track north of town and to the Boranup Forest.

RECOMMENDATION 4: Document the Indigenous history of the region.

RECOMMENDATION 5: Document wildflowers, birds and flowers of the area and promote them, including the extension of the Foreshore Park (Single Men's Hut site) and the planting of native flora.

RECOMMENDATION 6: Develop and promote a local Art Trail (similar to the Margaret River Open Studios concept)

RECOMMENDATION 7: Create murals on the Eziway and Bottleshop walls.

RECOMMENDATION 8: The Arboreta's at Willow Springs and Asplin Road to be conserved, interpreted and promoted.

Nannup has a comprehensive calendar of events that involve many members of the community, including the Nannup Music Festival, Nannup Flower and Garden Festival, Nannup Art Festival, Nannup Cup, Making Smoking History Forest Rally, Festival of Country Gardens, Woodaburrup Cup, Boat Races and more recently cycling races, rides and events.

The Council and community has embraced 'The Garden Village' concept for the town and much effort is put into the streetscape and gardens with annual plantings of tulips, bulbs and annuals. Several of the events and festivals focus on this theme and community groups maintain gardens and reserves including the Community House gardens and Reconciliation pathway near the Old Railway Bridge.

The Friends of the Foreshore maintains the reserve land along the railway line near the river, clearing weeds and planting endemic species.

The Nannup Music Club, Nannup Arts Council, Nannup Community Resource Centre, Nannup Historical Society and Nannup Men's Shed each has their own premises which assists to build their sustainability. Community House which is located at Number 2 Brockman St is a collocation of several organisations and groups. The Friends of the Community House are currently fundraising and seeking funding support to renovate the building, making it more user-friendly and environmentally sustainable.

The Foreshore Park and Nannup Amphitheatre are being developed to encourage economic growth and venues for social participation and inclusion. Infrastructure including the stage and sound shell, market stalls, temporary fencing, water, power, parking and toilets assists to reduce costs for organisations presenting events and build a venue that is of regional significance.

The Nannup Film Society has installed cinema equipment into the Town Hall, presenting fortnightly films through a community cinema model.

	TO BE COMPLETED
CULTURAL VENUES IMPROVEMENTS REQUIRED	WITHIN:
TOWN HALL	
Town Hall floor sanded and levelled	2 years
Sound and lighting system upgraded	2 years
Kitchen upgraded in Town Hall	2 years
Front entry to Town Hall installed to be appropriate for events	2 years

RECREATION CENTRE	
Wifi installed for events	1 year
Multi- purpose bar/kiosk area upgraded	5 years
Stage area with green room, 3 phase power and backstage entry	5 years
Storage area upgraded	5 years
Multi- purpose flooring	5 years
sound and lighting improved	5 years
New chairs purchased	1 year
In floor power/electrical points installed	5 years

FORESHORE PARK	
Green rooms with dressing rooms with power for fridges next to main stage	5 years
Additional ground area lighting	5 years
Bitumen parking area at end of Brockman St to have water points and drainage installed to improve its functionality	2 years
Water tank installed at both ends of market stalls	1 year
Ground around market stalls to be concreted	2 years
Water point installed in overflow camping area	1 year
Ground lighting in overflow camping area	2 years
Concert parking across bridge	1 year
Shade at front of market stall area	1 year
Solar lights at each end of Railway Bridge to be fixed or replaced	1 year
Permanent roof on stage	3-5 years

The following recommendations are outcomes of community consultation and identified projects that could be developed:

RECOMMENDATION 9: Continue development of infrastructure at event venues throughout the town as per Council budget allocation, community group contributions and grant funding availability.

RECOMMENDATION 10: Undertake a youth arts program focused on the Foreshore Park.



Places

The Village Green (also known as Forest Park) was named in honour of Fred Green's grandfather J.T. Whittle, who assisted to build the Bowling Club, Town Hall and Supper room. In 1908 a tennis court was constructed on the south eastern border of this area where the picnic table is now located. Mr Whittle had moved to Nannup from England where the Village Green was a focal point of a community and he missed having this space. When the buildings were constructed, the area between all of these facilities became known as the Village Green, as was the tradition in England.

The area between the Old Roads Board building and Melo Velo was originally a Council Depot. In the early 2000's the area was planned for the construction of the TimeWood Centre building. During the development of this project there was resounding community support to retain this area as public open space and for community events and activities.

Tank 7 is a Department of Environment and Conservation site with a fire supply water tank to the East of Nannup on Brockman Highway. Historically it has been a great picnic and lookout across the townsite. More recently it has been informally used as a downhill mountain bike site. Access to the site is via Department of Environment and Conservation land and easements. Minimal improvements are required to the site which would be a multi-activity recreational site.

Consultation indicated strongly that young people strongly connect with the skate park and would like to see this developed further, incorporating cultural elements into the design.

Ellis Creek Mill site is located on the Balingup Rd, which is identified as one of the most scenic drives in the South West. Ellis Creek Mill site is a heritage site on Department of Environment and Conservation land surrounded by native jarrah and karri forests. This site is located within a fragile environment and development would need to be sensitive to this. The Department of Biodiversity, Conservation and Environment (DBCA) and the Shire of Nannup have conducted site visits of these sites to consider development issues. The development of these sites would assist with current risk management issues and add to the bank of heritage and eco-tourism sites along the Balingup Rd.

The following recommendations are outcomes of community consultation and identified projects that could be developed:

RECOMMENDATION 11: To formalise the name of the area as the Village Green and to signpost it appropriately.

RECOMMENDATION 12: To undertake community consultation to formally adopt a name for the garden between the Old Roads Board Building and Melo Velo.

RECOMMENDATION 13: To develop the Ellis Creek Mill site in conjunction with DBCA and community groups, whilst consulting with neighbouring properties.

RECOMMENDATION 14: In consultation with youth investigate upgrades to the skate park, with cultural features incorporated into the design.

RECOMMENDATION 15: Heritage buildings vested with Council are moved from the disposable asset register and a maintenance schedule is developed and initiated.

RECOMMENDATION 16: Establish Gussie's Mill as an eco-tourism site with free camping.

RECOMMENDATION 17: The Mill at Donnelly River Village conserved and promoted along with cultural and heritage buildings and sites in the townsite.







Community

Nannup is a vibrant community and many people live here because of the environment, caring nature and friendliness of the people. The town relies heavily on volunteers for many of the day to day activities, service delivery and events.

Many artists reside in the community and participate in cultural activities. Public artworks have been donated or created by artists as part of projects and events including the town entry statement, Nannup Tiger, cycle art bike racks, public seating and the totems.

Nannup has attracted national attention at times as the place where Thylacine's once resided, partly because of reported sightings but also because of a practical joke acted out by locals in the 1970's. This story is alluring for many people because we want to believe that this amazing creature is somehow still alive against the odds a real battler. In some ways we identify with this feisty creature because we are a town that has at times struggled to survive. The tiger has been utilized by local people as a mascot (for the Football club) and an identity for many local businesses used by Nannup Tiger Cottages and the Music Club. Most recently the Business Initiative Group Nannup (BigN) has designed and created the Stripes in the Forest project. Using an App visitors and residents use the technology to locate the Nannup Tigers, located in different locations

Consultation undertaken with youth valued the peaceful environment, friendly community, forest, river, cafes and the skate park.

The following recommendations are outcomes of community consultation and identified projects that could be developed:

RECOMMENDATION 19: Develop a permanent exhibition based on the Thylacine, telling the story of the Nannup Tiger, including its alleged extinction and the risk that faces other endangered flora and fauna by the impact of both white man and introduced species.

RECOMMENDATION 20: Market Nannup as a cultural and artistic centre of the South West, whilst fostering the development of individual artists through partnerships with community groups.

RECOMMENDATION 21: Continue to collect the oral histories of senior residents and identities of our town.

RECOMMENDATION 22: Undertake a youth arts project to create sulo bin stickers that promote Nannup.

RECOMMENDATION 23: Establish Nannup as a centre of excellence in textile artworks and develop a textiles festival.

RECOMMENDATION 24: A database of public artwork is established, with key sculptures moved from the disposable asset register, with insurance and maintenance schedules adopted. Develop and promote a sculpture trail around Nannup.

RECOMMENDATION 25: Establish a creative hub in partnership with the Nannup Arts Council.

RECOMMENDATION 26: In partnership with the Creative Corner establish a program of professional development workshops and performance/mentor opportunities in Nannup for musicians.

RECOMMENDATION 27: A Percent for Art program is developed for new subdivisions.

RECOMMENDATION 28: Identify a location for Nannup specific artefacts and memorabilia to be stored and renovated.

RECOMMENDATION 29: Complete the Significant Tree project.

RECOMMENDATION 30: Conserve and preserve the boiler at the Recreation Centre (currently stored at the Depot)









Conclusion

Where to from here?

The Cultural planning process is intended to be ongoing using a continuous improvement cycle.

The Nannup Cultural Plan will be advertised for public comment and adopted by Council. An annual budget is allocated to leverage grant funding for project implementation and to assist partnership development with community groups.

The key recommendations will then be considered when updating Council's Community Strategic Plan. Community organisations are also encouraged to consider this document in their planning and capital works. It is anticipated that this document will be updated as recommendations are implemented and evaluated every year so that it remains relevant, and stimulates growth in culture and the arts in our community.









References:

Australian Bureau of Statistics (2006) Shire of Nannup

Bullied L, Dewing J (2000) *On the Blackwood, A Guide to the Blackwood River,* Blackwood Environment Centre, Bridgetown WA

Department of Culture and the Arts (2003), *Creative Connection*- An Arts in Education Policy Consultation Paper, Government of Western Australia

Department of Indigenous Affairs website: www.dia.wa.gov.au

Dortch C (1996) *Prehistory Down Under: archaeological investigations of submerged Aboriginal sites at Lake Jasper, Western Australia*; Western Australian Museum; Perth.

Hartley A (1987) War Clouds over Nannup, Shire of Nannup, A&L Printers, Bunbury

Hallam S (1979) Fire and Hearth, Australian Institute of Aboriginal Studies, Canberra

McDonald E, Coldrick B, Villiers L;(2005) *Study of Groundwater- Related Aboriginal Cultural Values on the Gnangara Mound, Western Australia* http://www.water.wa.gov.au/PublicationStore/first/82492.pdf accessed online July 5 2010

Shire of Busselton (2005) Cultural Plan, Shire of Busselton

Shire of Mundaring (2009) Cultural Plan, Shire of Mundaring

Shire of Waroona (2006) Community Cultural Plan, Shire of Waroona

Slee S (1987) *The Haunt of the Marsupial Wolf*, South West Printing Company, Bunbury

Talbot L(2003) Nannup, A Place to Stop and Rest; Hesperian Press, Victoria Park, Perth











15 – 18th August 2019 10 Warren Rd Nannup WA 6275 www.nannupgardens.org.au

Nicole Botica ECDO Nannup Shire PO Box 11 Nannup WA 6275

24th July 2019

Dear Nicole

The Nannup Garden Village Inc (NGV) would like to thank you for the opportunity to comment on the proposed Cultural Plan 2019.

We are very pleased that the Shire is keen to continue the objectives as laid out, especially the continuation of the Garden Village Theme.

We agree with all the recommendations but of particular importance to us are the following.

- 9 the continued upgrading of event venues. We note that additional event parking is due for completion in 1 year. We hope this proceeds as a high priority.
- 11 & 12 formalisation of a name for the two areas mentioned.
- 15 We agree very much with this and would like to recommend that Community House is included.
- 29 this has been an ongoing project and we would like to see it completed.

We feel that the Flower and Garden Festival, celebrating its 23rd Festival this year is also added to the Cultural asset list.

The Dog and Tea roses are included as a Cultural Asset, these were cut down quite markedly, we would like to recommend that these are allowed to grow back into the trees and make the statement they once did.

There is also a very significant old rose (it is listed in many Heritage Rose Books) on the entrance to town on the right hand side before the bridge, as you come from Busselton; we like to recommend that this is saved, as one has already been lost due to verge spraying.

This area, apart from the white entry statement gates, is also not particular inviting as an entrance to Town and we would like to recommend that it is cleaned up and planted, possibly with some deciduous trees.

With reference to the Cultural improvements recommended completion times could we recommend that the Town hall entrance is completed in one year. As a winter event we always have problems with the doors swelling and impossible to close.

Kind regards

Maggie Longmore

Chair Nannup Garden Village Committee

Organisers of the Nannup Flower and Garden Festival

mlongmore@westnet.com.au



MONTHLY FINANCIAL REPORT (Containing the Statement of Financial Activity) For the Period Ended 30 June 2019

LOCAL GOVERNMENT ACT 1995 LOCAL GOVERNMENT (FINANCIAL MANAGEMENT) REGULATIONS 1996

TABLE OF CONTENTS

Monthly Sum	imary information	2 - 3
Statement of	Financial Activity by Program	4
Statement of	Financial Activity By Nature or Type	5
Statement of	Capital Acquisitions and Capital Funding	6
Note 1	Significant Accounting Policies	7 - 9
Note 2	Explanation of Material Variances	10
Note 3	Net Current Funding Position	11
Note 4	Cash and Investments	12
Note 5	Budget Amendments	13
Note 6	Receivables	14
Note 7	Cash Backed Reserves	15
Note 8	Capital Disposals	16
Note 9	Rating Information	17
Note 10	Information on Borrowings	18
Note 11	Grants and Contributions	19
Note 12	Trust	20
Note 13	Details of Capital Acquisitions	21

SHIRE OF NANNUP

Information Summary

For the Period Ended 30 June 2019

Key Information

Report Purpose

This report is prepared to meet the requirements of *Local Government (Financial Management) Regulations 1996, Regulation 34*.

Overview

Summary reports and graphical progressive graphs are provided on pages 2 - 3.

Statement of Financial Activity by reporting program

Is presented on page 3 and shows a surplus as at 30 June 2019 of \$1,673,776.

Items of Significance

The material variance adopted by the Shire of Nannup for the 2018/19 year is \$30,000 or 10% whichever is the greater. The following selected items have been highlighted due to the amount of the variance to the budget or due to the nature of the revenue/expenditure. A full listing and explanation of all items considered of material variance is disclosed in Note 2.

Capital Expenditue

	% Collected / Completed	۸.	nual Budgat		VTD Dudget	v	TD Astus!
Significant Projects	Completed	An	nual Budget		YTD Budget	Y	TD Actual
Grants, Subsidies and Contributions							
Operating Grants, Subsidies and Contributions	204%	; -\$	899,798	-\$	1,625,349	-\$	1,832,597
Non-operating Grants, Subsidies and Contributions	92%	; -\$	960,000	-\$	960,000	-\$	887,499
	146%	; -\$	1,859,798	-\$	2,585,349	-\$	2,720,097
Rates Levied	100%	\$	1,705,445	\$	1,705,445	\$	1,704,777
% Compares current ytd actuals to annual budget							
		Р	rior Year 30	С	urrent Year 30		
Financial Position			June 2018		June 2019		Note
Adjusted Net Current Assets	56%	\$	1,453,632	\$	812,072		3
Cash and Equivalent - Unrestricted		\$	2,534,384	\$	2,622,802		3 & 4
Receivables - Rates	122%	\$	147,487	\$	180,061		3 & 6
Receivables - Other	341%	\$	171,679	\$	585,195		3 & 6
Payables	17%	\$	402,731	\$	70,254		3

[%] Compares current ytd actuals to prior year actuals at the same time

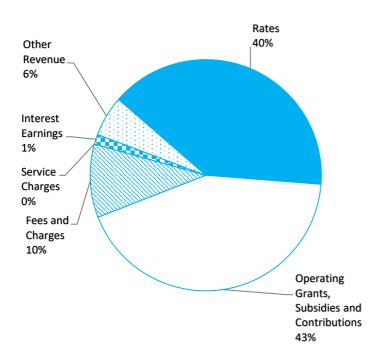
Note: The Statements and accompanying notes are prepared based on all transactions recorded at the time of preparation and may vary due to transactions being processed for the reporting period after the date of preparation.

Preparation

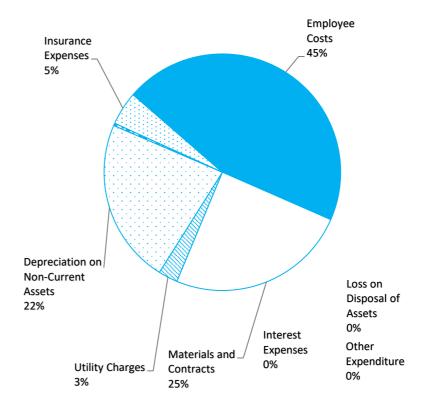
Prepared by: Robin Lorkiewicz
Reviewed by: Tracie Bishop
Date prepared: 15/08/2019

SHIRE OF NANNUP Information Summary For the Period Ended 30 June 2019

Operating Revenue



Operating Expenditure



SHIRE OF NANNUP STATEMENT OF FINANCIAL ACTIVITY (Statutory Reporting Program) For the Period Ended 30 June 2019

	Note	Americal Divident	YTD Budget	YTD Actual	Var. \$ (b)-(a)	Var. % (b)- (a)/(a)	Var.
	Note	Annual Budget \$	(a) \$	(b) \$	\$	%	_
Opening Funding Surplus(Deficit)		1,454,343	1,454,343	1,453,632	(711)	(0%)	
Revenue from operating activities							
Governance		0	0	0	0		
General Purpose Funding - Rates	9	1,705,445	1,705,445	1,704,777	820,005	116%	
General Purpose Funding - Other		703,964	703,964	1,523,969	(29,650)	(12%)	
Law, Order and Public Safety		248,790	248,790	219,140	(29,650)	(12%)	
Health		12,975	12,975	21,559	8,584	66%	
Education and Welfare		29,819	29,819	227,940	198,122	664%	
Housing		16,000	16,000	16,000	0	0%	
Community Amenities		276,868	276,868	298,211	21,343	8%	
Recreation and Culture		19,936	19,936	18,426	(1,510)	(8%)	
Transport		62,284	62,284	109,473	47,189	76%	
Economic Services		24,730	24,730	70,528	45,798	185%	
Other Property and Services	-	110,000	110,000	67,108	(42,892)	(39%)	
Expenditure from operating activities		3,210,810	3,210,810	4,277,130			
Governance		(967,323)	(967,323)	(810,805)	156,518	16%	
General Purpose Funding		(101,941)	(101,941)	(55,468)	46,473	46%	
Law, Order and Public Safety		(881,283)	(881,283)	(652,020)	229,263	26%	
Health		(54,951)	(54,951)	(50,101)	4,849	9%	
Education and Welfare		(135,746)	(135,746)	(118,632)	17,114	13%	
Housing		(30,410)	(30,410)	(26,687)	3,723	12%	
Community Amenities		(385,478)	(385,478)	(292,111)	93,368	24%	
Recreation and Culture		(262,088)	(262,088)	(219,861)	42,227	16%	
Transport		(1,508,135)	(1,508,135)	(972,940)	535,194	35%	
Economic Services		(165,345)	(165,345)	(160,188)	5,157	3%	
Other Property and Services		(862,303)	(862,303)	(869,738)	(7,435)	(1%)	
		(5,355,002)	(5,355,002)	(4,228,550)			
Financing Costs							
Community Amenities	_	(9,868)	(9,868)	(3,151)	6,717	(68%)	
Operating activities evaluded from hudget		(9,868)	(9,868)	(3,151)			
Operating activities excluded from budget Add back Depreciation		821,280	821,280	841,439	20.150	20/	
Adjust (Profit)/Loss on Asset Disposal	8	118,126	118,126	(24,210)	20,159	2%	_
Adjust Provisions and Accruals	0	118,120	0	(25,362)	(142,336) (25,362)	(120%)	•
Amount attributable to operating activities	-	(1,214,654)	(1,214,654)	837,297	(23,302)		
Lucyantina Anticitata							
Investing Activities Non-operating Grants, Subsidies and Contributions	11	960,000	960,000	887,499 0	(72,501)	(8%)	
Proceeds from Disposal of Assets	8	131,818	131,818	71,364	(60,454)	(46%)	•
Land Held for Resale	-	0	0	0	0	,/	
Land and Buildings	13	(150,000)	(150,000)	(160,537)	(10,537)	(7%)	
Infrastructure Assets - Roads	13	(535,036)	(535,036)	(575,935)	(40,899)	(8%)	
Infrastructure Assets - Public Facilities	13	0	0	0	0		
Infrastructure Assets - Footpaths	13	0	0	0	0		
Infrastructure Assets - Drainage	13	0	0	0	0		
Plant and Equipment	13	(228,000)	(228,000)	(234,439)	(6,439)	(3%)	
Furniture and Equipment	13	(18,000)	(18,000)	0	18,000	100%	A
Amount attributable to investing activities		160,782	160,782	(12,048)			
Financing Actvities							
Proceeds from New Debentures		(350,000)	(350,000)	(350,000)	0	0%	
Proceeds from Advances		350,000	350,000	350,000	0	0%	
Self-Supporting Loan Principal	_	43,386	43,386	42,808	(578)	(1%)	
Transfer from Reserves	7	293,500	293,500	237,800	(55,700)	(19%)	•
Repayment of Debentures	10	(43,386)	(43,386)	(42,808)	578	1%	
Transfer to Reserves	7 _	(687,000)	(687,000)	(842,905)	(155,905)	(23%)	•
Amount attributable to financing activities		(393,500)	(393,500)	(605,105)			
Closing Funding Surplus(Deficit)	3	6,971	6,971	1,673,776			

Indicates a variance between Year to Date (YTD) Budget and YTD Actual data as per the adopted materiality threshold. Refer to Note 2 for an explanation of the reasons for the variance.

 $This \, statement \, is \, to \, be \, read \, in \, conjunction \, with \, the \, accompanying \, Financial \, Statements \, and \, notes.$

SHIRE OF NANNUP STATEMENT OF FINANCIAL ACTIVITY (By Nature or Type) For the Period Ended 30 June 2019

Amended YTD YTD Var. \$ Var. % Amended Annual Budget Actual (b)-(a) (b)-(a)/(a) Var. Note Budget (b) (a) **Opening Funding Surplus (Deficit)** 1,454,343 1,454,343 1,453,632 (711) (0%) Revenue from operating activities 9 1,705,445 1,705,445 1,704,777 (668) (0%) Operating Grants, Subsidies and Contributions 11 918 938 918 938 1.832.597 913.659 99% Fees and Charges 421,404 438,749 421,404 17,345 4% Service Charges Interest Earnings 43,868 43,868 59,050 15,182 35% Other Revenue 121.156 121.156 241.958 120,802 100% 3.210.810 3.210.810 4.277.130 **Expenditure from operating activities** (1.920.166) (1.920.166) (1.687.582) **Employee Costs** 232.584 12% (1.829.407) (1.829.407) Materials (923.809) 905.597 50% Contracts (390.000) (390,000) (471.886) (81,886) (21%) **Utility Charges** (92,249) (92,249) (98,804) (6,555) (7%) Depreciation on Non-Current Assets (821,280) (821,280) (841,439) (20,159) (2%) Interest Expenses (9,868) (9,868) (12,540) (2,673) (27%) (182,575) (182,575) Insurance Expenses (171.429) 11.146 6% Other Expenditure (1.200)(1.200)1.200 100% (Profit)/Loss on Sale of Assets (118, 126)(118, 126)(24.210) 93,916 80% (5,364,870) (5,364,870) (4,231,700) Operating activities excluded from budget Add back Depreciation 821,280 821,280 841,439 20,159 2% Adjust (Profit)/Loss on Asset Disposal 8 118,126 118,126 (24,210) (142,336) (120%) (25.362) Adjust Provisions and Accruals (25,362) Amount attributable to operating activities (1,214,654) (1,214,654) 837,297 **Investing activities** Non-Operating Grants, Subsidies and Contributions Proceeds from Disposal of Assets 960 000 960 000 11 887.499 (72 501) (8%) 8 131,818 131,818 71,364 (60,454) (46%) Land Held for Resale Land and Buildings 13 (150,000) (150,000) (160,537) (10,537) (7%) Infrastructure Assets - Roads 13 (535,036) (535,036) (575,935) (40,899) (8%) Infrastructure Assets - Public Facilities 13 0 0 0 Infrastructure Assets - Footpaths 13 0 0 0 Infrastructure Assets - Drainage 13 Plant and Equipment 13 (228,000) (228,000) (234,439) (6,439) (3%) Furniture and Equipment 13 (18,000)(18,000)18,000 100% (12,048) Amount attributable to investing activities 160.782 160.782 **Financing Activities** Proceeds from New Debentures (350.000)(350.000)(350.000)0 0% 350,000 350.000 Proceeds from Advances 350.000 0 0% 43,386 43,386 Self-Supporting Loan Principal 42,808 (578) (1%) Transfer from Reserves 293,500 293,500 237,800 (55,700) (19%) Repayment of Debentures 10 (43,386) (43,386)(42,808) 578 Transfer to Reserves (687 000) (687 000) (842.905) (155.905) (23%) Amount attributable to financing activities (393,500) (393,500) (605,105)

3

6,971

6,971

1,673,776

1,666,804

23910%

Indicates a variance between Year to Date (YTD) Budget and YTD Actual data as per the adopted materiality threshold Refer to Note 2 for an explanation of the reasons for the variance.

This statement is to be read in conjunction with the accompanying Financial Statements and notes.

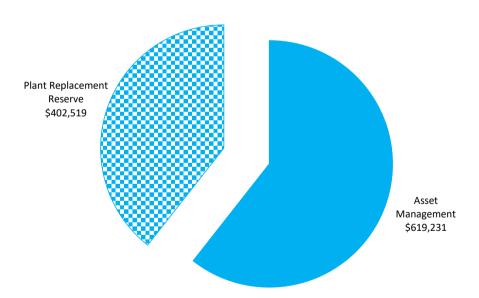
Closing Funding Surplus (Deficit)

SHIRE OF NANNUP STATEMENT OF CAPITAL ACQUSITIONS AND CAPITAL FUNDING For the Period Ended 30 June 2019

Capital Acquisitions

		YTD Actual	YTD Actual	A a	Amended	VTD Actual	
	Note	New /Upgrade (a)	(Renewal Expenditure) (b)	Amended YTD Budget (d)	Annual Budget	YTD Actual Total (c) = (a)+(b)	Variance (d) - (c)
		\$	\$	\$	\$	\$	\$
Land and Buildings	13	(160,537)	0	0	(150,000)	(160,537)	(160,537)
Infrastructure Assets - Roads	13	(575,935)	0	(535,036)	(535,036)	(575,935)	(40,899)
Infrastructure Assets - Public Facilities	13	0	0	0	0	0	0
Infrastructure Assets - Footpaths	13	0	0	0	0	0	0
Infrastructure Assets - Drainage	13	0	0	0	0	0	0
Proceeds from Advances		0	0	350,000	350,000	350,000	0
Plant and Equipment	13	(234,439)	0	(228,000)	(228,000)	(234,439)	(6,439)
Furniture and Equipment	13	0	0	0	(18,000)	0	0
Capital Expenditure Totals		(970,911)	0	(413,036)	(581,036)	(620,911)	(207,875)
Capital acquisitions funded by:							
Capital Grants and Contributions				(174,140)	(145,000)	(315,453)	
Borrowings				(350,000)	(350,000)	(350,000)	
Other (Disposals & C/Fwd)				131,818	131,818	71,364	
Council contribution - Cash Backed Reserves							
Asset Management		(100,000)	85,000	\$619,231	(100,000)	(15,000)	(634,231)
Plant Replacement Reserve		(126,800)	120,000	\$402,519	(138,000)	(6,800)	(409,319)
Council contribution - operations				(1,042,465)	20,146	(5,022)	
Capital Funding Total				(413,036)	(581,036)	(620,911)	





Note 1: Significant Accounting Policies

(a) Basis of Accounting

This statement comprises a special purpose financial report which has been prepared in accordance with Australian Accounting Standards (as they Critical Accounting Estimates

The preparation of a financial report in conformity with Australian Accounting Standards requires management to make judgements, estimates and (b) The Local Government Reporting Entity

All Funds through which the Council controls resources to carry on its functions have been included in this statement. In the process of reporting on the (c) Rounding Off Figures

All figures shown in this statement are rounded to the nearest dollar.

(d) Rates, Grants, Donations and Other Contributions

Rates, grants, donations and other contributions are recognised as revenues when the local government obtains control over the assets comprising the

Revenues, expenses and assets are recognised net of the amount of GST, except where the amount of GST incurred is not recoverable from the (f) Cash and Cash Equivalents

Cash and cash equivalents include cash on hand, cash at bank, deposits available on demand with banks and other short term highly liquid investments (g) Trade and Other Receivables

Trade and other receivables include amounts due from ratepayers for unpaid rates and service charges and other amounts due from third parties for Receivables expected to be collected within 12 months of the end of the reporting period are classified as current assets. All other receivables are

General

Inventories are measured at the lower of cost and net realisable value. Net realisable value is the estimated selling price in the ordinary course of *Land Held for Resale*

Land held for development and sale is valued at the lower of cost and net realisable value. Cost includes the cost of acquisition, development,

(i) Fixed Assets

All assets are initially recognised at cost. Cost is determined as the fair value of the assets given as consideration plus costs incidental to the

(j) Depreciation of Non-Current Assets

All non-current assets having a limited useful life are systematically depreciated over their useful lives in a manner which reflects the consumption of

Depreciation is recognised on a straight-line basis, using rates which are reviewed each reporting period. Major depreciation rates and periods are:

Asset	Years	Method
Buildings	20 to 100 years	Straight Line
Furniture and Equipment	4 to 20 years	Straight Line
Plant and Equipment	5 to 20 years	Straight Line
Sealed Roads		
formation	not depreciated	
pavement	80 years	Straight Line
seal		
bituminous seals	34 years	Straight Line
asphalt surfaces	43 years	Straight Line
Gravel Roads		
formation	not depreciated	
pavement	80 years	Straight Line
Formed roads		
formation	not depreciated	
pavement	80 years	Straight Line
Footpaths - slab	50 to 60 years	Straight Line
Kerbs	100 years	Straight Line
Parks & Gardens	50 to 75 years	Straight Line
Water Supply Piping and Draing Systems	75 to 130 years	Straight Line
Bridges	90 to 110 years	Straight Line

(k) Trade and Other Payables

Trade and other payables represent liabilities for goods and services provided to the Council prior to the end of the financial year that are unpaid and (I) Employee Benefits

The provisions for employee benefits relates to amounts expected to be paid for long service leave, annual leave, wages and salaries and are calculated (i) Wages, Salaries, Annual Leave and Long Service Leave (Short-term Benefits)

The provision for employees' benefits to wages, salaries, annual leave and long service leave expected to be settled within 12 months represents the (ii) Annual Leave and Long Service Leave (Long-term Benefits)

The liability for long service leave is recognised in the provision for employee benefits and measured as the present value of expected future payments (m) Interest-bearing Loans and Borrowings

All loans and borrowings are initially recognised at the fair value of the consideration received less directly attributable transaction costs. After initial Borrowings are classified as current liabilities unless the Council has an unconditional right to defer settlement of the liability for at least 12 months **Borrowing Costs**

Borrowing costs are recognised as an expense when incurred except where they are directly attributable to the acquisition, construction or production (n) Provisions

Provisions are recognised when: The council has a present legal or constructive obligation as a result of past events; it is more likely than not that an (o) Current and Non-Current Classification

In the determination of whether an asset or liability is current or non-current, consideration is given to the time when each asset or liability is expected (p) Nature or Type Classifications

Rates

All rates levied under the Local Government Act 1995. Includes general, differential, specific area rates, minimum rates, interim rates, back rates, exOperating Grants. Subsidies and Contributions

Refer to all amounts received as grants, subsidies and contributions that are not non-operating grants.

Non-Operating Grants, Subsidies and Contributions

Amounts received specifically for the acquisition, construction of new or the upgrading of non-current assets paid to a local government, irrespective of **Profit on Asset Disposal**

Profit on the disposal of assets including gains on the disposal of long term investments. Losses are disclosed under the expenditure classifications.

Fees and Charges

Revenues (other than service charges) from the use of facilities and charges made for local government services, sewerage rates, rentals, hire charges,

Service Charges

Service charges imposed under Division 6 of Part 6 of the Local Government Act 1995. Regulation 54 of the Local Government (Financial Management) Interest Earnings

Interest and other items of a similar nature received from bank and investment accounts, interest on rate instalments, interest on rate arrears and Other Revenue / Income

Other revenue, which can not be classified under the above headings, includes dividends, discounts, rebates etc.

Employee Costs

All costs associate with the employment of person such as salaries, wages, allowances, benefits such as vehicle and housing, superannuation, Materials and Contracts

All expenditures on materials, supplies and contracts not classified under other headings. These include supply of goods and materials, legal expenses, Utilities (Gas, Electricity, Water, etc.)

Expenditures made to the respective agencies for the provision of power, gas or water. Exclude expenditures incurred for the reinstatement of **Insurance**

All insurance other than worker's compensation and health benefit insurance included as a cost of employment.

Loss on asset disposal

Loss on the disposal of fixed assets.

Depreciation on non-current assets

Depreciation expense raised on all classes of assets.

Interest expenses

Interest and other costs of finance paid, including costs of finance for loan debentures, overdraft accommodation and refinancing expenses.

Other expenditure

Statutory fees, taxes, provision for bad debts, member's fees or State taxes. Donations and subsidies made to community groups.

(r) Program Classifications (Function/Activity)

Shire of Nannup operations as disclosed in these financial statements encompass the following service orientated activities/programs.

GOVERNANCE

Objective:

To provide a decision making process for the efficient allocation of scarce resources.

Activities:

Administration and operation of facilities and services to members of council; other costs that relate to the tasks of assisting elected members and

GENERAL PURPOSE FUNDING

Objective:

To collect revenue to allow for the provision of services.

Activities:

Rates, general purpose government grants and interest revenue.

LAW, ORDER, PUBLIC SAFETY

Objective

To provide services to help ensure a safer community.

Activities:

Supervision of various by-laws, fire prevention, emergency services and animal control.

HEALTH

Objective:

To provide an operational framework for good community health.

Activities:

Food quality, building sanitation and sewage.

EDUCATION AND WELFARE

Objective:

To provide services to disadvantaged persons, the elderly, children and youth.

Activities:

Operation of pre-school, provision of youth support.

HOUSING

Objective:

Help ensure adequate housing.

Activities:

Maintenance of staff and rental housing.

COMMUNITY AMENITIES

Objective:

To provide services required by the community.

Activities:

Rubbish collection services, operation of tip, noise control, administration of the town planning scheme, maintenance of cemetery and maintenance of

RECREATION AND CULTURE

Objective:

To establish and effectively manage infrastructure and resource which will help the social well being of the community.

Activities:

Maintenance of halls, recreation centre and various reserves; operation of library.

TRANSPORT

Objective:

To provide effective and efficient transport services to the community.

Activities:

Construction and maintenance of streets, roads, bridges; cleaning of streets, depot maintenance.

ECONOMIC SERVICES

Objective:

To help promote the shire and its economic wellbeing.

Activities:

Assistance to tourism, area promotion, building control, noxious weeds, vermin control.

OTHER PROPERTY AND SERVICES

Objective:

To accurately allocate plant and labour costs across the various programs of Council.

Activities:

Private works operations, plant repairs and operations costs.

Note 2: Explanation of Material Variances

The material variance thresholds are adopted annually by Council as an indicator of whether the actual expenditure or revenue varies from the year to date budget materially.

The material variance adopted by Council for the 2018/19 year is \$30,000 or 10% whichever is the greater.

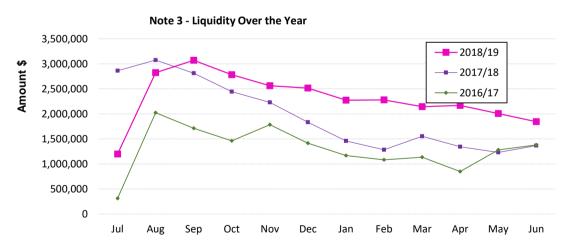
Reporting Program	Var. \$	Timing/ Permanent	Explanation of Variance
Operating Revenues	\$		
GRANTS AND SUBSIDIES - OPERATING	1,500	Permanent	Small Library activation grant for Seniors
FEES AND CHARGES	200	Permanent	Small increase in fees & charges overall
NTEREST EARNINGS	2,000	Permanent	Increase in instalment interest
OTHER REVENUE	90,000	Permanent	Sale of Council gravelfor Bushfire Mitigation Project
Operating Expense			
			Overall cost of employment remains stable. Variations are the
			result of Mechanic reducing hours and a Workers
			Compensation claim. However portion of wages now covered within grant funding resulting in an overall saving from Council
EMPLOYEE COSTS	124,000	Permanent	revenue which will now be used in other areas.
MATERIAL AND CONTRACTS	-142,650.00	Permanent	Large variance as result of Bushfire Mitigation works not included within budget.
VIATERIAL AND CONTRACTS	-142,030.00	remanent	targe variance as result of businite initigation works not included within budget.
	-\$18,650.00		
Capital Revenue			
			The receival of Bushfire Mitigation funding has resulted in a
			significant grant increase for 18/19. This has resulted in rate
CRANTS SUBSIDIES AND CONTRIBUTIONS	472.000		income previously being allocated to wages now being moved to reserve funds
GRANTS, SUBSIDIES AND CONTRIBUTIONS	472,000	Permanent	to reserve funds
	Ć472.000.00		
	\$472,000.00		
Capital Expenses			
PLANT AND EQUIPMENT	-15,000.00	Permanent	Purchase of Grave Shoring system
NFRASTRUCTURE ASSETS - OTHER	-472,000.00	Permanent	No Material Variance
	-\$487,000.00		
Other Items			
TRANSFER TO RESERVES	-652,000.00	Permanent	No Material Variance
RATE REVENUE	10,000	Permanent	Interim rating higher than anticipated
DPENING FUNDING SURPLUS (DEFICIT)	588,921	Permanent	
	555,522	· cciiciic	The second secon
	-\$53,079.00		

Gross (Deficit) / Surplus Expected	t	ORIG EST	
Revenue	\$		93,700.00
Expenditure	-\$		18,650.00
Capital	-\$		15,000.00
Other Items	-\$		53,079.00
Projected (Deficit) / Surplus	\$		6,971.00

Note 3: Net Current Funding Position

Positive=Surplus (Negative=Deficit)

		Last Years Closing	This Time Last Year	Current
	Note	30 June 2018	30 Jun 2018	30 Jun 2019
		\$	\$	\$
Current Assets				
Cash Unrestricted	4	2,534,384	2,534,384	1,519,341
Cash Restricted - Conditions over Grants	11	(725,551)	(725,551)	(940,860)
Cash Restricted	4	2,017,696	2,017,696	2,622,802
Receivables - Rates & Rubbish		147,487	147,487	180,061
Receivables - Other	6	171,679	171,679	585,195
Interest / ATO Receivable/ Trust	6	33,247	33,247	34,765
Inventories	_	6,240	6,240	6,240
		4,185,182	4,185,182	4,007,545
Less: Current Liabilities				
Payables		(402,731)	(402,731)	(70,254)
Provisions	_	(364,580)	(364,580)	(389,941)
		(767,311)	(767,311)	(460,195)
Less:				
Cash Reserves	7	(2,017,696)	(2,017,696)	(2,622,802)
Restricted Assets		(19,324)	(19,324)	(77,316)
YAC Committee		(16,250)	(16,250)	(16,250)
ATO Liability		10	10	(60,156)
Loans receivable - Clubs/Institutions		(33,844)	(33,844)	(92,605)
		(2,087,104)	(2,087,104)	(2,869,129)
Add:				
Cash Backed Long Service Leave	-	122,864	122,864	133,852
		122,864	122,864	133,852
	•	1,453,632	1,453,632	812,072



Comments - Net Current Funding Position

\$72,992 of Trust Funds moved to Restricted Assets, Payables consists of only outstanding Purchase Orders of \$70,254. \$940,860 of Carry Forward Grant Funding out of Unrestricted Cash at Bank.

Note 4: Cash and Investments

					Total		Interest	Maturity
		Unrestricted	Restricted	Trust	Amount	Institution	Rate	Date
		\$	\$	\$	\$			
(a)	Cash Deposits							
	Municipal Bank Account	1,519,091			1,519,091	CBA	Tiered	At Call
	Reserve Bank Account		2,622,802		2,622,802	CBA	Tiered	At Call
	Trust Bank Account			0	-	CBA	Tiered	At Call
	Cash On Hand	250			250	N/A	Nil	On Hand
(b)	Term Deposits							
	Municipal				-	-	-	-
	Reserves				-	-	-	-
	Total	1,519,341	2,622,802	0	4,142,143			

Comments/Notes - Investments

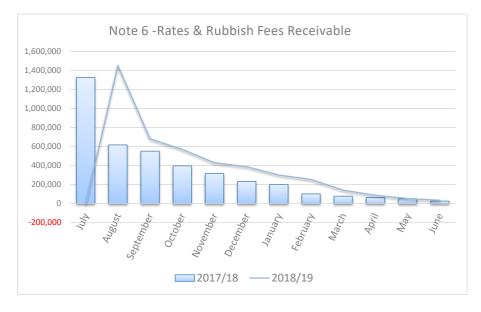
Note 5: Budget Amendments Amendments to original budget since budget adoption. Surplus/(Deficit)

					Non Cook	Increase in	Docress in	Amended
Budget Adoption	iL Code	Description	Council Resolution	Classification	Non Cash Adjustment	Increase in Available Cash	Decrease in Available Cash	Budget Runr Balance
Sorylan Brought Forward antendment		·						\$
Exponention and income left from original budget Generality Gene				Opening Surplus(Deficit)				865
Operating Primanent Changes Operating Eguenes Operating Egue		Surplus Brought Forward amendment				588,921		1,453,
Cocoranace Coc		Expenditure and Income Net from original Budget					(865,003)	588,
14.000								
Descript Operates 0.00000 0.0000 0.0000 0.0000 0.0000 0.0000 0.0000 0.00000 0.0000 0.0000 0.0000 0.0000 0.0000 0.0000 0.00000 0.00000 0.0000 0.0000 0.0000 0.0000 0.0000 0.0000 0.0000 0.00								
1.000 207.00								574,
Computer Moniterance Computer Moniterance Computer Sponses E.0.000	1420.02	Refreshments		Operating Expenses			(3,000)	571,
Assert Management Recover Transfer in 19.187	1620.02	Grants		Operating Expenses			(1,000)	570,
Salayment Reserve 12,000	3720.02	Computer Maintenance		Operating Expenses			(10,000)	560,
	3550.09	Asset Management Reserve Transfer In	18187	Operating Expenses			(85,000)	475
General Purpose Funding Base Incrome Operating Revenue 1,0,000	3540.09	Equipment Reserve	18187	Operating Expenses			(20,000)	455,
Mate Income	3550.09	Infrastructure Reserve		Operating Expenses			(50,000)	405
Staff Training								415,
	2610.25	Instalment Interest		Operating Revenue		2,000		417
	14920.02	Staff Training		Operating Expenses			(2,000)	415
Law & Order	3820.02	Printing and Stationery		Operating Expenses			(6,000)	409
Marchael Community Commu	4120.02	Postage		Operating Expenses			(2,000)	407
Animal Control expenses C,000								
	19020 02			Operating Evacaces			(7,000)	400
19730.66 Buthfile Midgation works: employee costs Operating Expenses (150,000)								400,
1973.06 Bushfire Mitigation works Operating Expenses (150,000)								395
1973.06 Bushiffe Mitigation works Operating Expenses (20,000)								293,
Page		Bushfire Mitigation works		Operating Expenses			(150,000)	143
Basance	9730.60	Bushfire Mitigation works		Operating Expenses			(220,000)	(76,
	8430.23	Fines & Penalties - Ranger		Operating Revenue		2,000		(74,
Education & Welfare	8330.23	Dog Registrations		Operating Revenue		1,000		(73,
15330 CD Initiative	9930.24	Grant - Emergency Management Plan Review		Capital Revenue		472,000		398
15330 CD Initiative								
11230.02 Community Development Grants Operating Expenses (14,000)								
Housing								395
Housing								381
17120.02 Staff Housing Maintenance 18187 Operating Expenses (6,000)	.1320.02	Youth Programs		Operating Expenses			(1,000)	380
17120122 Staff Housing Maintenance 18187		Housing						
Community Amenities	7120.02	-	18187	Operating Expenses			(6,000)	374
Community Amenities		_	10107					369
17720.02 Waste Management Site 18187 Operating Expenses (40,000)							(1,000)	
18330.23 Mobile Bin Charges Operating Revenue 2,000		Community Amenities						
18330.23 Mobile Bin Charges	7720.02	Waste Management Site	18187	Operating Expenses			(40,000)	329
1832.0.9 Waste Management Site Reserve transfer in 18187		Mobile Bin Charges		Operating Revenue		2.000		331
21720.02			10107			2,000	(20,000)	311
2302.02 Cemetery Operations & Maintenance 18187			10107			6.000	(20,000)	317
Recreation and Culture		_	10107			0,000	(15 000)	302
Recreation and Culture			10107					299
29930.22							(5,555)	
Transport 32120.02 Footpath Program Operating Expenses (40,000) 34100.02 Road Verge Maintenance Operating Expenses (40,000) 34200.02 Traffic Signs Control Operating Expenses (40,000) 34800.01 Traffic Signs Control Operating Expenses (5,000) 34800.09 Gravel Reserve Reserve Contribution In Operating Expenses (12,000) 34800.09 Plant Reserve - Transfer In 18187 Operating Expenses (142,000) 36820.09 Plant Reserve - Transfer In 18187 Operating Expenses (120,000) **Economic Development** 39620.02 Regional Promotion Operating Expenses (4,650) 39999.09 Gryscillus Road Surveying 18187 Operating Expenses (30,000) 39120.02 Caravan Park Legal Costs Operating Expenses (5,000) **Other Property & Services** 43120.02 Training Budget Operating Expenses (5,000) **Other Property & Services** 44120.01 Plant Overhead wages Operating Expenses (5,000) **Capital Expenditure** Restricted Assets - for integrated planning, Niche Wall installation & WBAC Regional promotion 19/20, Quannup Garried Forwards Capital Expenses (85,000) **Capital Expenses (85,000) **Capital Expensers (85,000) **Ca		Recreation and Culture						
Transport	9930.22	Activation grant - Seniors		Operating Revenue		1,500		301
32120.02 Footpath Program Operating Expenses (40,000) 34100.02 Road Verge Maintenance Operating Expenses (5,000) 34100.02 Traffic Signs Control Operating Expenses (5,000) 33200.01 Local Road Maintenance employee cost Operating Expenses (5,000) 34800.09 Gravel Reserve Reserve Contribution In Operating Expenses (12,000) 36820.09 Plant Reserve - Transfer In 18187 Operating Expenses (120,000) Economic Development Seconomic Development	9220.02	Library Office Expenses		Operating Expenses			(1,500)	299
32120.02 Footpath Program Operating Expenses (40,000) 34100.02 Road Verge Maintenance Operating Expenses (5,000) 34100.02 Traffic Signs Control Operating Expenses (5,000) 33200.01 Local Road Maintenance employee cost Operating Expenses (5,000) 34800.09 Gravel Reserve Reserve Contribution In Operating Expenses (12,000) 36820.09 Plant Reserve - Transfer In 18187 Operating Expenses (120,000) Economic Development Seconomic Development								
A3410.02 Road Verge Maintenance Operating Expenses 40,000 32400.02 Traffic Signs Control Operating Expenses (5,000) 33800.01 Local Road Maintenance employee cost Operating Expenses 102,000 34800.09 Gravel Reserve Reserve Contribution In Operating Expenses (142,000) 36820.09 Plant Reserve - Transfer In 18187 Operating Expenses (120,000) Economic Development Seconomic Development Regional Promotion Operating Expenses (4,650) 39660.02 Riverside trail Operating Expenses (9,000) 39120.02 Caravan Park Legal Costs Operating Expenses (5,000) Other Property & Services Training Budget Operating Expenses (4,000) 4420.02 Training Budget Operating Expenses (5,000) 4420.02 OHS Training Budget Operating Expenses (5,000) 4420.01 Plant Overhead wages Operating Expenses 25,000 4420.02 OHS Training Budget Operating Expenses 25,000 4420.03 Sale of Materials Operating Expenses 25,000 4420.01 Plant Overhead wages Operating Expenses 25,000 4420.02 OHS Training Budget Operating Expenses 25,000 4420.03 Sale of Materials Operating Expenses (85,000) Carried Forwards Capital Expenditure Restricted Assets - for integrated planning, Niche Wall installation & WBAC Regional promotion 19/20, Quannup Capital Expenses (85,000)								
Traffic Signs Control Operating Expenses (5,000)							(40,000)	259
33800.01 Local Road Maintenance employee cost Operating Expenses 102,000 34800.09 Gravel Reserve Reserve Contribution in Operating Expenses (142,000) 36820.09 Plant Reserve - Transfer in 18187 Operating Expenses (120,000) Economic Development 39620.02 Regional Promotion Operating Expenses (4,650) 39660.02 Riverside trail Operating Expenses (9,000) 99999.09 Gryscillus Road Surveying 18187 Operating Expenses (30,000) 39120.02 Caravan Park Legal Costs Operating Expenses (5,000) Other Property & Services 43120.02 Training Budget Operating Expenses (5,000) 44620.02 OHS Training Budget Operating Expenses (5,000) 44620.03 Sale of Materials Operating Expenses (5,000) Capital Expenditure Restricted Assets - for integrated planning, Niche Wall installation & WBAC Regional promotion 19/20, Quannup Carried Forwards Capital Expenses (85,000)						40,000		299
34800.09 Gravel Reserve Reserve Contribution In Operating Expenses (142,000) 36820.09 Plant Reserve - Transfer In 18187 Operating Expenses (120,000) Economic Development 39620.02 Regional Promotion Operating Expenses (4,650) 39660.02 Riverside trail Operating Expenses (9,000) 39999.09 Gryscillus Road Surveying 18187 Operating Expenses (30,000) 39120.02 Caravan Park Legal Costs Operating Expenses (5,000) Other Property & Services 43120.02 Training Budget Operating Expenses (4,000) 44620.02 OHS Training Budget Operating Expenses (5,000) 44720.01 Plant Overhead wages Operating Expenses (5,000) Capital Expenditure Restricted Assets - for integrated planning, Niche Wall installation & WBAC Regional promotion 19/20, Quannup Gapital Expenses (85,000) Capital Expenditure Restricted Assets - for integrated planning, Niche Wall installation & WBAC Regional promotion 19/20, Quannup Garried Forwards Capital Expenses (85,000)	2400.02	Traffic Signs Control		Operating Expenses			(5,000)	294
Regional Promotion Second Expenses Second	3800.01			Operating Expenses		102,000		396
Economic Development 39620.02 Regional Promotion Operating Expenses (4,650) 39660.02 Riverside trail Operating Expenses (9,000) 99999.09 Gryscillus Road Surveying 18187 Operating Expenses (30,000) 39120.02 Caravan Park Legal Costs Operating Expenses (5,000) Other Property & Services 43120.02 Training Budget Operating Expenses (4,000) 44620.02 OHS Training Budget Operating Expenses (5,000) 44720.01 Plant Overhead wages Operating Expenses (5,000) 43230.30 Sale of Materials Operating Expenses 25,000 43230.30 Sale of Materials Operating Expenses 90,000 Capital Expenditure Restricted Assets - for integrated planning, Niche Wall installation & WBAC Regional promotion 19/20, Quannup Carried Forwards Capital Expenses (85,000)	4800.09	Gravel Reserve Reserve Contribution In		Operating Expenses			(142,000)	254
Agegonal Promotion Operating Expenses (4,650) Agegonal Promotion Operating Expenses (9,000) Agegonal Promotion Operating Expenses (9,000) Agegonal Promotion Operating Expenses (9,000) Agegonal Promotion Operating Expenses (30,000) Agegonal Promotion Operating Expenses (5,000) Other Property & Services Agegonal Promotion Operating Expenses (5,000) Other Property & Services Agegonal Promotion Operating Expenses (4,000) Agegonal Promotion Operating Expenses (5,000) Other Property & Services Agegonal Promotion Operating Expenses (5,000)	6820.09	Plant Reserve - Transfer In	18187					134
Regional Promotion Operating Expenses (4,650) Regional Promotion Operating Expenses (4,650) Riverside trail Operating Expenses (9,000) Riverside trail Operating Expenses (9,000) Riverside trail Operating Expenses (30,000) Riverside Training Expenses (5,000) Other Property & Services 43120.02 Training Budget Operating Expenses (4,000) Riverside Riverside Services 44720.01 Plant Overhead wages Operating Expenses (5,000) Riverside R		Face and Baseless and						
3960.02 Riverside trail Operating Expenses (9,000) 99999.09 Gryscillus Road Surveying 18187 Operating Expenses (30,000) 39120.02 Caravan Park Legal Costs Operating Expenses (5,000) Other Property & Services 43120.02 Training Budget Operating Expenses (4,000) 44620.02 OHS Training Budget Operating Expenses (5,000) 44720.01 Plant Overhead wages Operating Expenses (5,000) 43230.30 Sale of Materials Operating Expenses 9,000 Capital Expenditure Restricted Assets - for integrated planning, Niche Wall installation & WBAC Regional promotion 19/20, Quannup Gapital Expenses (85,000) Capital Expenditure Capital Expenditure Restricted Assets - for integrated planning, Niche Wall installation & WBAC Regional promotion 19/20, Quannup Gapital Expenses (85,000)	10630.62	The state of the s		Operating Euro			(4.650)	400
9999.09 Gryscillus Road Surveying 18187 Operating Expenses (30,000) 39120.02 Caravan Park Legal Costs Operating Expenses (5,000) Other Property & Services 43120.02 Training Budget Operating Expenses (4,000) 44620.02 OHS Training Budget Operating Expenses (5,000) 44720.01 Plant Overhead wages Operating Expenses (5,000) 43230.30 Sale of Materials Operating Expenses (2,000) 43230.30 Sale of Materials Operating Expenses (5,000) Capital Expenditure Restricted Assets - for integrated planning, Niche Wall installation & WBAC Regional promotion 19/20, Quannup Carried Forwards (85,000)		-						129
Other Property & Services 3120.02 Training Budget Operating Expenses (5,000) 43120.02 Training Budget Operating Expenses (4,000) 44620.02 OHS Training Budget Operating Expenses (5,000) 44720.01 Plant Overhead wages Operating Expenses 25,000 43230.30 Sale of Materials Operating Expenses 90,000 Capital Expenditure Restricted Assets - for integrated planning, Niche Wall installation & WBAC Regional promotion 19/20, Quannup Garried Forwards Capital Expenses (85,000)								120
Other Property & Services 43120.02 Training Budget Operating Expenses (4,000) 44620.02 OHS Training Budget Operating Expenses (5,000) 44720.01 Plant Overhead wages Operating Expenses 25,000 43230.30 Sale of Materials Operating Expenses 90,000 Capital Expenditure Restricted Assets - for integrated planning, Niche Wall installation & WBAC Regional promotion 19/20, Quannup Garried Forwards Capital Expenses (85,000)			18187					90
43120.02 Training Budget Operating Expenses (4,000) 44620.02 OHS Training Budget Operating Expenses (5,000) 44720.01 Plant Overhead wages Operating Expenses 25,000 43230.30 Sale of Materials Operating Revenue 90,000 Capital Expenditure Restricted Assets - for integrated planning, Niche Wall installation & WBAC Regional promotion 19/20, Quannup 99920.09 Carried Forwards Capital Expenses (85,000)	9120.02	Caravan Park Legal Costs		Operating Expenses			(5,000)	85
43120.02 Training Budget Operating Expenses (4,000) 44620.02 OHS Training Budget Operating Expenses (5,000) 44720.01 Plant Overhead wages Operating Expenses 25,000 43230.30 Sale of Materials Operating Revenue 90,000 Capital Expenditure Restricted Assets - for integrated planning, Niche Wall installation & WBAC Regional promotion 19/20, Quannup 99920.09 Carried Forwards Capital Expenses (85,000)		Other Property & Services						
44620.02 OHS Training Budget Operating Expenses (5,000) 44720.01 Plant Overhead wages Operating Expenses 25,000 43230.30 Sale of Materials Operating Expenses 90,000 Capital Expenditure Restricted Assets - for integrated planning, Niche Wall installation & WBAC Regional promotion 19/20, Quannup 99920.09 Carried Forwards Capital Expenses (85,000)	3120.02			Operating Expenses			(4.000)	81
44720.01 Plant Overhead wages Operating Expenses 25,000 43230.30 Sale of Materials Operating Revenue 90,000 Capital Expenditure Restricted Assets - for integrated planning, Niche Wall installation & WBAC Regional promotion 19/20, Quannup 99920.09 Carried Forwards Capital Expenses (85,000)								76
A3230.30 Sale of Materials Operating Revenue 90,000 Capital Expenditure Restricted Assets - for integrated planning, Niche Wall installation & WBAC Regional promotion 19/20, Quannup Garried Forwards Capital Expenses (85,000)						25 000	(3,000)	
Capital Expenditure Restricted Assets - for integrated planning, Niche Wall installation & WBAC Regional promotion 19/20, Quannup 99920.09 Carried Forwards Capital Expenses (85,000)		-						101 191
Restricted Assets - for integrated planning, Niche Wall installation & WBAC Regional promotion 19/20, Quannup Garried Forwards Capital Expenses (85,000)	·323U.3U	Suic or Materials		operating nevenue		90,000		191
Restricted Assets - for integrated planning, Niche Wall installation & WBAC Regional promotion 19/20, Quannup 99920.09 Carried Forwards Capital Expenses (85,000)								
installation & WBAC Regional promotion 19/20, Quannup 99920.09 Carried Forwards Capital Expenses (85,000)								
99920.09 Carried Forwards Capital Expenses (85,000)		Restricted Assets - for integrated planning, Niche Wall						
	0020.00			Canital Evenness			(0E 000)	100
Strategic linuatives reserve initial transfer in Capital Expenses (100,000)								106
	99.99.09	Strategic Initiatives Reserve Initial Transfer In		Capital Expenses			(100,000)	6
0 1,342,421 (2,200,453)						4 242 42	(2.202.1=-)	6

Classifications Pick List
Operating Revenue
Operating Expenses
Capital Revenue
Capital Expenses
Opening Surplus(Deficit) Non Cash Item

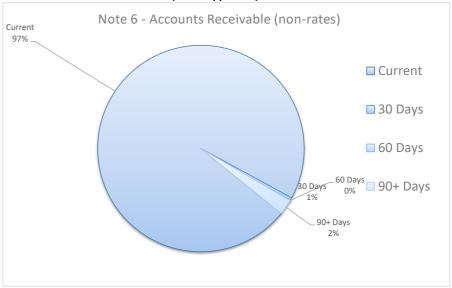
Note 6: Receivables

Receivables - Rates Receivable	30 Jun 2019	30 June 2018
	\$	\$
Opening Arrears Previous Years	94,693	68,506
Levied this year	1,704,777	1,591,879
Less Collections to date	(1,670,256)	(1,565,692)
Equals Current Outstanding	129,213	94,693
Net Rates Collectable	129,213	94,693
% Collected	97.98%	94.30%



Receivables - General Current 30 Days 60 Days 90+ Days 90+Days \$ \$ \$ \$ \$ Receivables - General 478,236 2,365 0 11,989 492,590 **Balance per Trial Balance Sundry Debtors** 492,590 Receivables - Other 127,370 **Total Receivables General Outstanding** 619,960 0.00 Error Check

Amounts shown above include GST (where applicable)

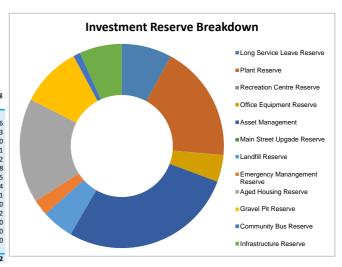


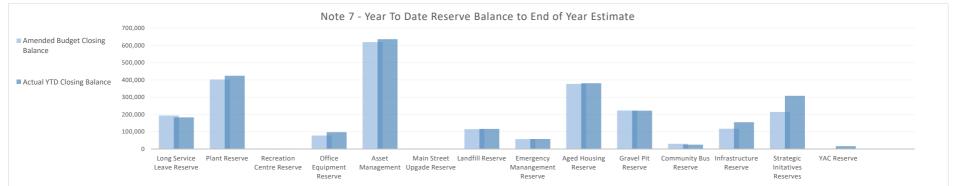
Comments/Notes - Receivables Rates

Comments/Notes - Receivables General

Note 7: Cash Backed Reserve

		Amended		Amended		Amended		Amended	
		Budget	Actual	Budget	Actual	Budget	Actual	Budget	
	Opening Balance	Interest	Interest	Transfers In	Transfers In	Transfers Out	Transfers Out	Closing	Actual YTD Closing
Name	1/7/2018	Earned	Earned	(+)	(+)	(-)	(-)	Balance	Balance
	\$	\$	\$	\$	\$	\$	\$	\$	\$
Long Service Leave Reserve	188,703	5,000	5,233	0	0	0	(11,000)	193,703	182,936
Plant Reserve	419,519	1,000	11,634	120,000	120,000	(138,000)	(126,800)	402,519	424,353
Recreation Centre Reserve	545	1,500	15	0	0	0	0	2,045	560
Office Equipment Reserve	75,458	500	2,093	20,000	20,000	(18,000)	0	77,958	97,551
Asset Management	633,231	1,000	17,560	85,000	85,000	(100,000)	(100,000)	619,231	635,792
Main Street Upgade Reserve	57	1,000	2	0	0	0	0	1,057	58
Landfill Reserve	93,746	1,000	2,600	20,000	20,000	0	0	114,746	116,345
Emergency Manangement Reserve	56,234	1,000	1,559	0	0	0	0	57,234	57,794
Aged Housing Reserve	370,827	6,000	10,283	0	0	0	0	376,827	381,111
Gravel Pit Reserve	80,000	1,000	0	142,000	142,000	0	0	223,000	222,000
Community Bus Reserve	24,376	1,000	676	5,000	0	0	0	30,376	25,052
Infrastructure Reserve	75,000	0	0	80,000	80,000	(37,500)	0	117,500	155,000
Strategic Initatives Reserves	0	0	0	215,000	308,000	0	0	215,000	308,000
YAC Reserve	0	0	0	0	16,250	0		0	16,250
	2,017,697	20,000	51,655	687,000	791,250	(293,500)	(237,800)	2,431,197	2,622,802





Note 8: Disposal of Assets

			YTD A	ctual			Amended	Budget	
Asset		Net Book				Net Book			
Number	Asset Description	Value	Proceeds	Profit	(Loss)	Value	Proceeds	Profit	(Loss)
		\$	\$	\$	\$	\$	\$	\$	\$
	Plant and Equipment					131,818	131,818		0
P170	Hyundai Sonata	15,000	16,364	1,364					
P558	Volvo Backhoe	80,574	55,000		(25,574)				
		95,574	71,364	1,364	(25,574)	131,818	131,818	0	0

Note 9: Rating Information		Number			YTD Ac	tual			Amended	Budget	
		of	Rateable	Rate	Interim	Back	Total	Rate	Interim	Back	Total
	Rate in	Properties	Value	Revenue	Rates	Rates	Revenue	Revenue	Rate	Rate	Revenue
RATE TYPE	\$		\$	\$	\$	\$	\$	\$	\$	\$	\$
Differential General Rate											
GRV	8.6979	418	6,793,736	590,912	8,913	0	599,825	590,912			590,912
UV	0.4534	207	118,337,000	536,540	0	0	536,540	536,540			536,540
UV Pastoral				0	0	0	0		0		0 0
Sub-Totals		625	125,130,736	1,127,452	8,913	0	1,136,365	1,127,452	0		0 1,127,452
	Minimum										
Minimum Payment	\$										
GRV	928.00	320	2,076,672	296,960	0	0	296,960	314,848	0		0 314,848
UV	1,118.00	200	25,824,398	223,600	0	0	223,600	205,712	0		0 205,712
Sub-Totals		520	27,901,070	520,560	0	0	520,560	520,560	0		0 520,560
		1,145	153,031,806	1,648,012	8,913	0	1,656,925	1,648,012	0		0 1,648,012
		_,		_,0 .0,0	3,525	J	0	_,0 .0,0	•		0 2,0 .0,022
Concession							0				0
Amount from General Rates							1,656,925				1,648,012
Ex-Gratia Rates							47,852				47,852
Specified Area Rates							0				0
Totals							1,704,777				1,695,864

Comments - Rating Information

Note 10: Information on Borrowings

(a) Debenture Repayments

			Principal		Principal		Inte	rest
			Repay	ments	Outsta	anding	Repay	ments
		New		Amended		Amended		Amended
Particulars	01 Jul 2018	Loans	Actual	Budget	Actual	Budget	Actual	Budget
			\$	\$	\$	\$	\$	\$
Governance								
Loan 37 NCRC	50,561		17,429	17,429	33,132	33,132	3,151	9,868 *
Loan 39 NMC		350,000	25,379	25,957	324,621	324,043	9,196	0
	50,561	350,000	42,808	43,386	357,753	357,175	12,346	9,868

All debenture repayments were financed by general purpose revenue.

(b) New Debentures

* Per SSL 2018_19

Note 11: Grants and Contributions

	Grant Provider	Туре	Opening Balance (a)	Amended Operating (b)	Capital	YTD Budget (a)+(b)	Annual Budget (d)	Post Variations (e)	Expected (d)+(e)		Actual (Expended) (c)	Unspent Grant (a)+(b)+(c)
				\$	\$	\$				\$	\$	\$
General Purpose Funding												
Grants Commission - General Equalisation	WALGGC	operating	(434,077)	(393,337)	0	(827,414)	(393,337)		(393,337)	(843,843)	843,843	0
Grants Commission - Roads	WALGGC	operating	(262,334)	(208,127)	0	(470,461)	(208,127)		(208,127)	(490,339)	490,339	0
Law, Order and Public Safety												
FESA LEVY DFES	Dept. of Fire & Emergency Serv.	Operating - Tied	0	(120,000)	0	(120,000)	(120,000)		(120,000)	(133,102)	133,102	0
Bushfire Management Plan	Dept. of Fire & Emergency Serv.	Operating - Tied	(19,140)	0	0	(19,140)	0		0	0	0	(19,140)
Bushfire Mitigation Works 2018/19	Dept. of Fire & Emergency Serv.	Non-operating	0	0	(472,000)	(472,000)	(472,000)		(472,000)	(436,738)	436,738	0
Grant FESA - SES	Dept. of Fire & Emergency Serv.	Operating - Tied	0	(12,000)	0	(12,000)	(12,000)		(12,000)	(18,659)	18,659	0
CESM MOA Grant	Dept. of Fire & Emergency Serv.	Operating	0	(87,550)	0	(87,550)	(87,550)		(87,550)	(58,494)	58,494	0
Education and Welfare												
Grants - Community Bus	Contributions	Operating	0	(2,000)	0	(2,000)	(2,000)		(2,000)	0	0	0
Local Drug Action Group	Local Drug Action Group	Non-operating	0	0	0	0	0		0	(4,144)	4,144	0
Family Fun Day	Dept. Regional Development	Operating	0	0	0	0	0		0	(13,632)	13,632	0
Community Development Grants	Dept. Regional Development	Non-operating	0	0	0	0	0		0	(12,645)	12,645	0
Community Development Grants	Dept. Regional Development	operating - Tied	(10.000)	(3,000)	0	(3,000)	(3,000)		(3,000)	(163,692)		
Department of Local Government, Active Healthy Living Kidsport	Dept of Local Government Dept. Regional Development	Operating - Tied Operating - Tied	(10,000)	(10,000)	0	(10,000) (10,000)	(10,000)		(10,000)	0	0	(10,000) 0
Recreation and Culture	Dept. riegional Development	operating rica	ū	(20,000)	· ·	(20,000)	(20,000)		(20,000)	ŭ		
Grants - Recreation and Culture	LotteryWest	Non-operating	0	0	(50,000)	(50,000)	(50,000)		(50,000)	(15,000)	15,000	0
Grants - Libraries	Good Things Foundation	Operating	0	(1,500)	0	(1,500)	(1,500)		(1,500)	(1,500)		0
Grants - Youth Activities	Dept. of Communities	Operating	0	(1,500)	0	(1,500)	(1,500)		(1,500)	(1,500)		
Transport	Septi of communicia	o per a timb	ū	ū	· ·	·	·		Ü	ŭ		
Roads To Recovery Grant - Cap	Roads to Recovery	Non-operating	0	0	(228,000)	(228,000)	(228,000)		(228,000)	(208,972)	208,972	0
MRD Grants - Capital Projects	Regional Road Group	Operating	0	(62,284)	0	(62,284)	(62,284)		(62,284)	(109,337)	109,337	0
Grant - Regional Road Group	Regional Road Group	Non-operating	0	02,204)	(210,000)	(210,000)	(210,000)		(210,000)	(210,000)	210,000	0
Grant Regional Road Group	Regional Road Group	Non operating	· ·	· ·	(210,000)	(210,000)	(210,000)		(210,000)	(210,000)	210,000	J
			(725,551)	(899,798)	(960,000)	(2,585,349)	(1,859,798)	0	(1,859,798)	(2,720,097)	2,571,096	(178,140)
JMMARY												
Operating	Operating Grants, Subsidies and	Contributions	(696,411)	(754,798)	0	(1,451,209)	(754,798)	0	(754,798)	(1,517,144)	1,517,144	0
Operating - Tied	Tied - Operating Grants, Subsidie	s and Contributions	(29,140)	(145,000)	0	(174,140)	(145,000)	0	(145,000)	(315,453)	166,453	(178,140)
Non-operating	Non-operating Grants, Subsidies		0	, , ,	(960,000)	(960,000)	(960,000)	0	(960,000)	(887,499)	887,499	
OTALS			(725,551)	(899,798)	(960,000)	(2,585,349)	(1,859,798)	0	(1,859,798)	(2,720,097)	2,571,096	(178,140)

Note 12: Trust Fund

Funds held at balance date over which the Shire has no control and which are not included in this statement are as follows:

	Opening Balance	Amount	Amount	Closing Balance
Description	01 Jul 2018	Received	Paid	30 Jun 2019
	\$	\$	\$	\$
BCITF Levy	0	3,860	3,700	160
BRB Levy	0	9,159	8,324	836
Bonds	44,732	44,864	(17,600)	71,996
Nomination Deposit	0	0	0	0
Donation Rec Centre Deposit	0	0	0	0
Nannup Community Bus	0	0	0	0
	44,732	57,883	(5,577)	72,992.15

72,992 Error 0.00

Note 13: Capital Acquisitions

			YTD Actual		Aı	mended Budget	:	
Assets	Account	New/Upgrade	Renewal	Total YTD	Annual Budget	YTD Budget	YTD Variance	Strate Refere Comn
		\$	\$	\$	\$	\$	\$	
Level of completion indicator, please see table at the end of th	his note for furth		Ť	*	•	Ť	Ţ	
Buildings								
Recreation And Culture								
Capital Works Recreation Centre	2574	68,738	0	68,738	150,000	0	68,738	
Town Hall	2422	14,858	0	14,858	0	0	14,858	
Recreation And Culture Total		83,596	0	83,596	150,000	0	83,596	
Buildings Total		160,537	0	160,537	150,000	0	160,537	
Furniture & Office Equip.								
Governance								
Shire Office	0254	0	0	0	0	0	0	
Shire Offices	0584	0	0	0	18,000	0	0	
Governance Total		0	0	0	18,000	0	0	
Furniture & Office Equip. Total		0	0	0	18,000	0	0	
Plant , Equip. & Vehicles								
Governance		0	0	0	0	0	0	
Vehicle purchases - Office Staff	0544	52,559	0	52,559	50,000	50,000	2,559	
Governance Total Transport		52,559	0	52,559	50,000	50,000	2,559	
Purchase Of Plant	3564	181,880	0	181,880	178,000	178,000	3,880	
Transport Total	3304	181,880	0	181,880	178,000	178,000		
Plant , Equip. & Vehicles Total		234,439	0	234,439	228,000	228,000		
Roads (Non Town)								
Transport								
Local Road Construction	3170	573,117	0	573,117	486,250	486,250	86,867	
Footpath Program	3210	418	0	418	48,786	48,786	(48,368)	
Transport Total		573,535	0	573,535	535,036	535,036	38,499	
Roads (Non Town) Total		573,535	0	573,535	535,036	535,036	38,499	
Streetscapes								
Economic Services								
Mainstreet Upgrade	3264	2,400	0	2,400	0	0		
Economic Services Total		2,400	0	2,400	0	0	2,400	
Streetscapes Total		2,400	0	2,400	0	0	2,400	
Capital Expenditure Total		970,911	0	970,911	931,036	763,036	207,875	
evel of Completion Indicators 9% 20%							30/06/2019	

Percentage YTD Actual to Annual Budget Expenditure over budget highlighted in red.